

Metropolitan Water Reclamation District of Greater Chicago

# MONITORING AND RESEARCH DEPARTMENT

**REPORT NO. 11-61** 

MONTHLY CONTROLLED SOLIDS

DISTRIBUTION REPORT

August 2011

November 2011

#### Metropolitan Water Reclamation District of Greater Chicago

100 East Erie Street

Chicago, Illinois 60611-3154

312.751.5190

Terrence J. O'Brien President Kathleen Therese Meany Vice President Gloria Alitto Majewski Chairman of Finance Frank Avila Patricia Horton Barbara J. McGowan Cynthia M. Santos Debra Shore Mariyana T. Spyropoulos

Board of Commissioners

**Thomas C. Granato,** Ph.D. Director of Monitoring and Research thomas.granato@mwrd.org

November 16, 2011

Mr. S. Alan Keller, P.E. Manager, Permit Section Illinois Environmental Protection Agency 1021 North Grand Avenue East P.O. Box 19276 Springfield, IL 62794-9276

Dear Mr. Keller:

Subject: Metropolitan Water Reclamation District of Greater Chicago – Controlled Solids Distribution Program Illinois Environmental Protection Agency Permit No. 2010-SC-0200, August 2011

This letter transmits information and data for the Metropolitan Water Reclamation District of Greater Chicago - Controlled Solids Distribution Program for August 2011, as required by Illinois Environmental Protection Agency Permit No. 2010-SC-0200.

Sludge flow schematic diagrams for solids processed during August 2011 are shown in  $\underline{\text{Figure 1}}$  - John E. Egan Water Reclamation Plant (WRP),  $\underline{\text{Figure 2}}$  - Calumet WRP, and  $\underline{\text{Figure 3}}$  - Stickney WRP.

Biosolids were distributed to five sites in August. The user information report for those sites is presented in <u>Table 1</u>, and the analysis of the composited biosolids delivered to those sites is presented in <u>Table 2</u>.

Very truly yours,

Thomas C. Granato, Ph.D. Director Monitoring and Research

TCG:OO:cm Attachments

cc: V. Aistars (USEPA)

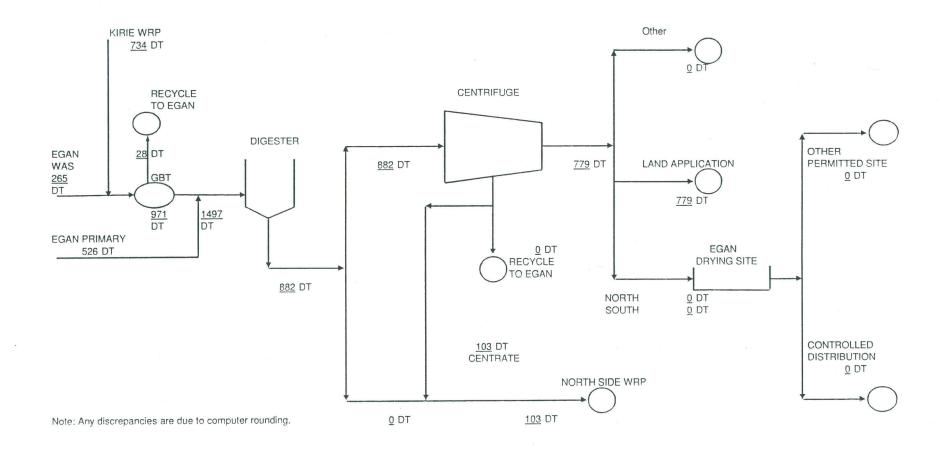
R. Sulski (IEPA)

K. Kits

C. O'Connor

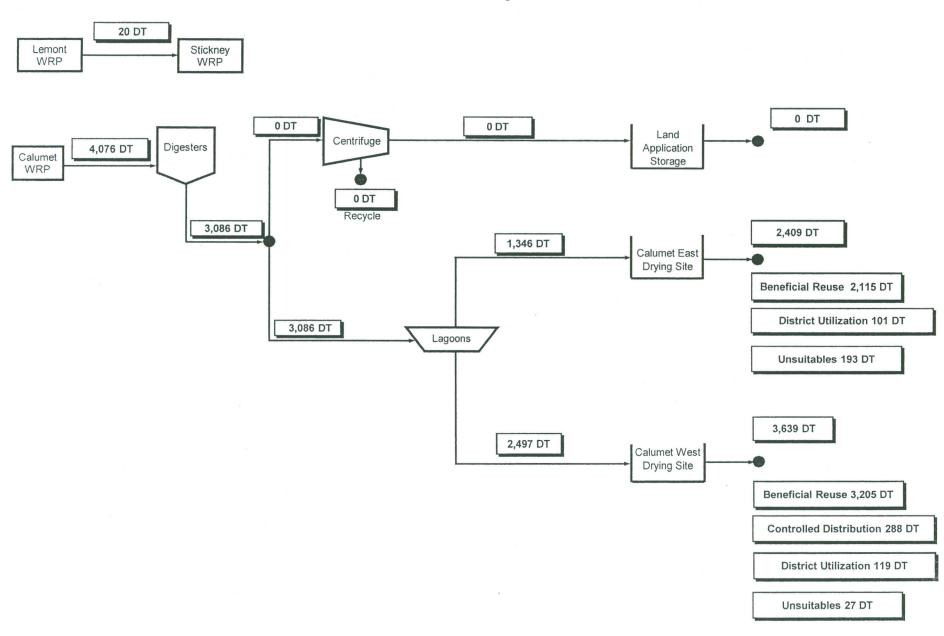
### J.E. EGAN WRP SOLIDS DISTRIBUTION-FIGURE 1

#### August-11



## **CALUMET WRP SOLIDS DISTRIBUTION - August 2011**

Figure 2



# STICKNEY WATER RECLAMATION PLANT SOLIDS DISTRIBUTION FOR AUGUST 2011 FIGURE 3

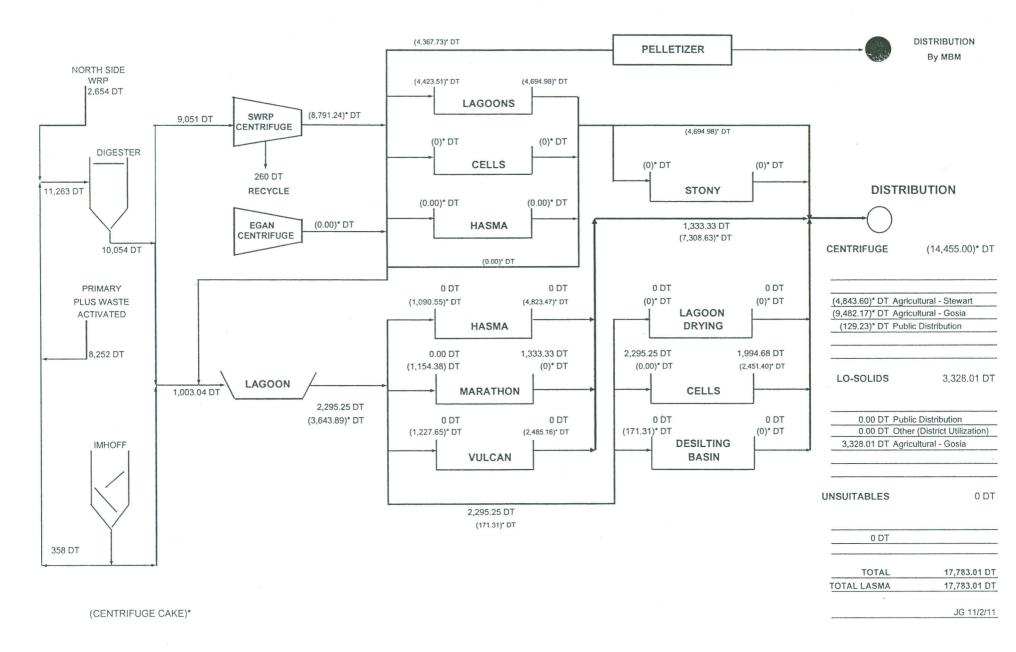


TABLE 1: CONTROLLED SOLIDS DISTRIBUTION PROGRAM USER INFORMATION REPORT FOR AGITATION-DRIED, ANAEROBICALLY-DIGESTED SOLIDS

	Name and Address of User			Quantity (dry tons)			Application	
Location No.		Source	Dates	2011 August	2011 Cumulative	Biosolids Use	Area (acres)	Rate (tons/acre)
1	Calumet WRP Metropolitan Water Reclamation District of Greater Chicago Chicago, IL 60628	Calumet WRP	2, 22	220.6	449.6	Incorporation with top soil for turf growth	3	73.5
2	Chicago Park District Ping Tom Memorial Park 300 W. 19th St Chicago, IL 60616	Calumet WRP	5	112.0	711.5	Incorporation with top soil for turf growth	2	56.0
3	Renwood Golf Course 701 E. Shorewood Rd Round Lake, IL 60073	Calumet WRP	5	19.9	19.9	Topdressing as fertilizer for turf growth	1	19.9
4	Morton Grove Park District Harrer Park 6500 W. Dempster Morton Grove, IL 60053	Calumet WRP	12, 16	156.1	156.1	Topdressing as fertilizer for turf growth	7	22.3
5	Morton Grove Park District Prairie View Park 6500 W. Dempster Morton Grove, IL 60053	Stickney WRP	19, 22, 23	129.2	129.2	Topdressing as fertilizer for turf growth	6	21.5

TABLE 2: ANALYSIS OF DIGESTED BIOSOLIDS APPLIED TO LAND FROM THE STICKNEY AND CALUMET WATER RECLAMATION PLANTS DRYING AREA DURING AUGUST 2011

			Stickney WRP			
User Location N	Jo <sup>.1</sup>	1	2, 3	1, 4	5	
Constituent	<u>Unit</u>					
рΗ		6.8	6.8	7.0	7.0	
Γotal Solids	%	66.7	88.0	72.0	72.9	
Γotal Volatile Solids	"	29.4	42.1	35.1	39.9	
Гotal Kjeldahl-N	mg/kg	9,724	17,745	13,738	16,081	
NH <sub>3</sub> -N	"	338	2,212	2,547	4,157	
Total P	"	16,316	16,312	13,539	12,902	
As	"	<10.0	<10.0	<10.0	<10.0	
Cd	"	2.3	2.1	2.3	3.2	
Cr	"	106	53	53	149	
Cu	"	331	378	394	425	
Hg	11	0.9	0.9	0.8	0.9	
Κ	11	1,764	2,730	1,807	2,880	
Mn	"	839	961	947	591	
Mo	"	3.3	10.4	9.7	10.4	
Ni	"	37.1	31.2	29.1	39.0	
Pb	"	83	88	88	113	
Se	"	< 5.0	< 5.0	< 5.0	< 5.0	
Zn	"	845	1069	1066	827	

<sup>&</sup>lt;sup>1</sup>Locations listed in <u>Table 1</u>.