

Metropolitan Water Reclamation District of Greater Chicago

RESEARCH AND DEVELOPMENT DEPARTMENT

REPORT NO. 06-21

MONTHLY REPORT OF THE FULTON COUNTY

ENVIRONMENTAL PROTECTION SYSTEM

JANUARY 2006

MAY 2006

Protecting Our Water Environment

Metropolitan Water Reclamation District of Greater Chicago

100 EAST ERIE STREET

CHICAGO, ILLINOIS 60611-3154

312.751.5600

James C. Harris Barbara J. McGowan Cynthia M. Santos Patricia Young Harry "Bus" Yourell

Frank Avila

BOARD OF COMMISSIONERS Terrence J. O'Brien President

Kathleen Therese Meany Vice President Gloria Alitto Majewski Chairman Of Finance

April 28, 2006

Richard Lanyon

Director of Research & Development

312 - 751 - 5190

Mr. S. Alan Keller, P.E. Manager, Permit Section Illinois Environmental Protection Agency P.O. Box 19276 Springfield, IL 62794-9276

Dear Mr. Keller:

Attached for your information and use is the January 2006 monthly report of the Fulton County Environmental Protection System.

Very truly yours,

Richard Lanyon

Director

Research and Development

RL:GT:spy Attachment

cc w/enc.:

Mr. Valdis Aistars, USEPA Region V

Mr. Ash Sajjad, USEPA Region V

Mr. Matthew Williams, USEPA Region V

IEPA Permit Section, Springfield IEPA Surveillance Section, Peoria Chairman of the Fulton County Board

Fulton County Board of Health Fulton County Zoning Office

cc via MWRDGC web site:

Drs.:

Granato

O'Connor

Cox Lindo Tian

Messrs.:

Jamjun

Sobanski Quintanilla Ballowe Kollias Dennison

Library

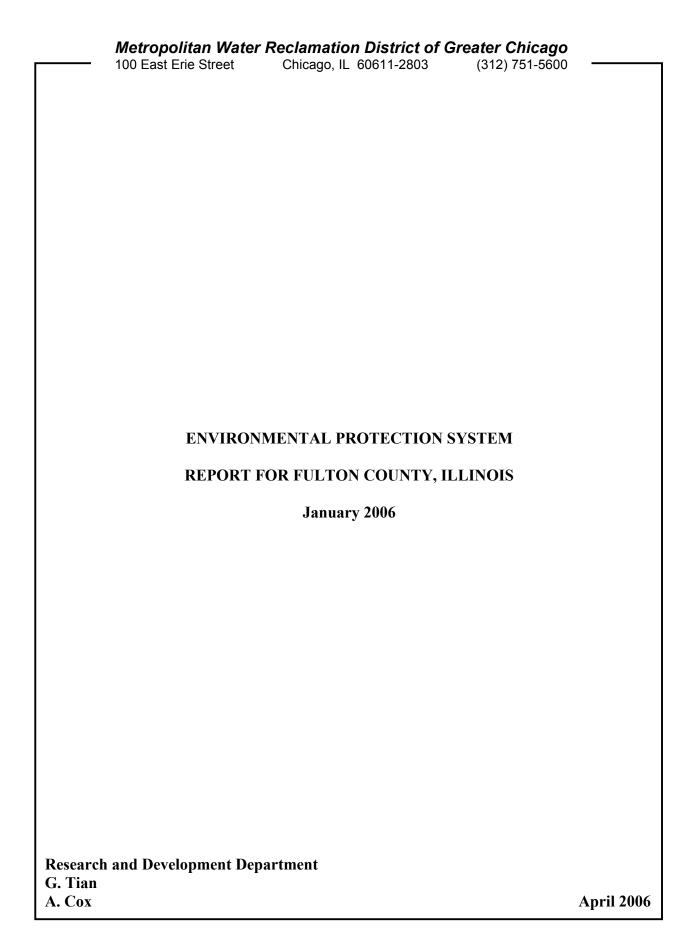


TABLE OF CONTENTS

	<u>Page</u>
FOREWORD	ii
LIST OF TABLES	iii
LIST OF FIGURES	iv
ACKNOWLEDGMENT	v
DISCLAIMER	v
DEWATERED BIOSOLIDS REPORT	1
WATER ANALYSIS REPORT	2
CLIMATOLOGICAL OBSERVATIONS	5
RECLAMATION OF COAL REFUSE PILES WITH BIOSOLIDS	7

FOREWORD

The data and information in this report fulfill the frequency of monitoring and the reporting requirements for the Land Application of Biosolids at the Fulton County Land Reclamation Project as specified in the Illinois Environmental Protection Agency Permit No. 2005-SC-5073 for January 2006.

LIST OF TABLES

Table No.	_	<u>Page</u>
1	Record of Climatological Observations for January 2006, Fulton County, Illinois, Station SEQ, Sec. 10, R3E, T6N	6

LIST OF FIGURES

Figure No.	<u>-</u>	<u>Page</u>
1	Farm Fields and Runoff Basins at the Land Reclamation Project at Fulton County, Illinois	3
2	Water Monitoring Locations at the Land Reclamation Project at Fulton County, Illinois	4
3	St. David Coal Refuse Pile Reclamation Site	8

ACKNOWLEDGMENT

Thanks are due to the staff of the Analytical Laboratories Division for assistance in conducting analyses and Ms. Sabina Yarn for typing this report.

DISCLAIMER

Mention of proprietary equipment and chemicals in this report does not constitute endorsement by the Metropolitan Water Reclamation District of Greater Chicago.

 Metropolitan Water	Reclamation District of G	Greater Chicago —	
100 East Erie Street	Reclamation District of G Chicago, IL 60611-2803	(312) 751-5600	
	FULTON COUNTY		
DEWA	TERED BIOSOLIDS REP	ORT	
	January 2006		

DEWATERED BIOSOLIDS REPORT

No dewatered biosolids were applied to fields during the month of January 2006. In addition, no supernatant was available for application to fields during this month. The last supernatant application was made in 1995, and the last biosolids application was made in 2004.

	Metropolitan Water I	Reclamation District of G	reater Chicago ———	
	100 East Erie Street	Reclamation District of G Chicago, IL 60611-2803	(312) 751-5600	
		FULTON COUNTY		
	WA	TER ANALYSIS REPORT		
		January 2006		
		January 2000		
1				

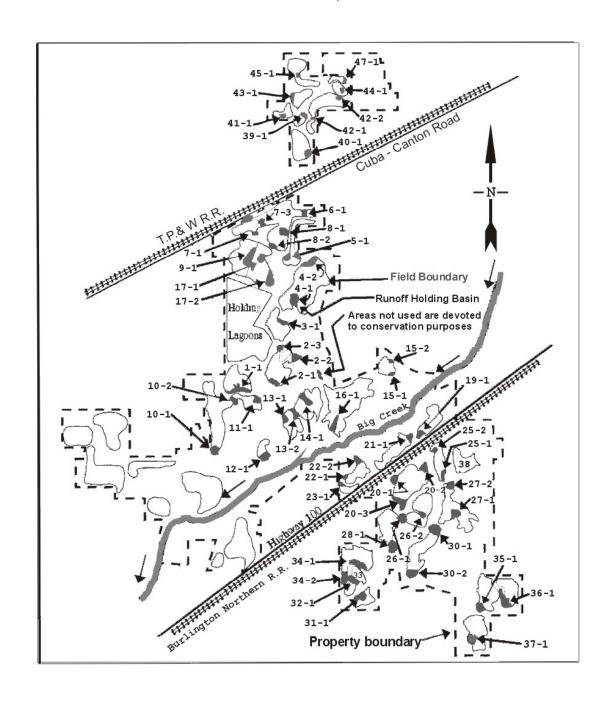
WATER ANALYSIS REPORT

There was no water release and sampling in retention basins during this month. A site plan of farm field and retention basin locations is attached in <u>Figure 1</u>.

The surface water sites (streams, reservoirs, and SP sites) and wells were also not sampled during the month. A site plan of water monitoring locations is attached in <u>Figure 2</u>.

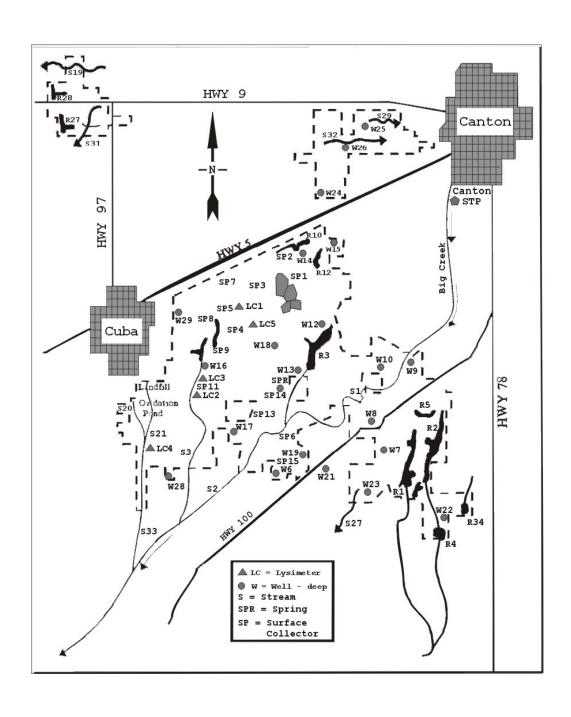
METROPOLITAN WATER RECLAMATION DISTRICT OF GREATER CHICAGO FIGURE 1

FARM FIELDS AND RUNOFF BASINS AT THE LAND RECLAMATION PROJECT AT FULTON COUNTY, ILLINOIS



METROPOLITAN WATER RECLAMATION DISTRICT OF GREATER CHICAGO FIGURE 2

WATER MONITORING LOCATIONS AT THE LAND RECLAMATION PROJECT AT FULTON COUNTY, ILLINOIS



	Metropolitan Water I	Reclamation District of G	reater Chicago —	
	100 East Erie Street	Chicago, IL 60611-2803	(312) 751-5600	
		FULTON COUNTY		
	CLIMAT	OLOGICAL OBSERVAT	IONS	
		January 2006		
		January 2006		
ı				

CLIMATOLOGICAL OBSERVATIONS

The daily climatological observations for January 2006 are summarized in <u>Table 1</u>. The total precipitation recorded for the month was 2.57 inches.

METROPOLITAN WATER RECLAMATION DISTRICT OF GREATER CHICAGO

TABLE 1

RECORD OF CLIMATOLOGICAL OBSERVATIONS FOR JANUARY 2006, FULTON COUNTY, ILLINOIS, STATION SEQ, SEC.10, R3E, T6N

	7	Temperatur	e	Precip	oitation		Wind	
		°C		rain, melted snow	snow, sleet, hail	m/S	m/S	
Date	Max	Min	Avg	(inches & hundredths)	(inches & tenths)	Avg	Max	Dir
1	9.9	-1.2	4.5	0.00		3.6	8.5	NE
2	13.1	4.4	9.2	0.42		3.2	9.8	NW
3	4.9	3.2	3.9	0.00		3.2	10.7	S
4	5.2	1.2	3.3	0.00		4.7	13.4	W
5	2.0	-0.8	0.3	0.00		3.3	9.8	NW
6	0.1	-1.6	-1.0	0.00		3.6	10.7	S
7	10.7	-2.2	2.8	0.00		2.4	9.8	S
8	16.1	0.1	5.8	0.00		3.9	8.9	NE
9	4.3	0.4	2.0	0.00		2.5	9.8	W
10	3.5	-2.8	0.8	0.14		2.2	8.5	N
11	9.9	0.3	4.4	0.00		3.8	11.2	SE
12	14.4	1.9	6.9	0.00		2.9	10.3	SE
13	6.4	-2.9	0.9	0.41		5.1	15.6	NW
14	6.0	-5.1	-0.9	0.00		2.5	12.5	W
15	7.4	-2.8	1.7	0.00		5.1	15.2	Е
16	14.8	-0.3	4.8	0.00		2.7	11.6	SE
17	1.8	-3.7	-1.6	0.00		6.1	17.0	W
18	6.4	-4.7	-0.3	0.00		4.6	15.2	W
19	16.4	0.9	7.9	0.00		3.6	13.4	SE
20	7.6	-1.6	1.0	0.45		3.0	9.8	N
21	0.2	-1.7	-0.9	0.02		2.4	8.0	NW
22	4.1	-3.6	-1.2	0.01		1.5	6.7	SE
23	2.1	-3.7	-2.0	0.00		3.1	11.2	S
24	8.6	-2.3	2.4	0.00		7.7	23.7	W
25	4.4	-5.4	-1.4	0.00		3.4	12.5	W
26	10.1	-6.7	1.6	0.00		2.8	9.4	SE
27	13.4	1.6	6.2	0.00		3.8	9.8	SE
28	9.7	4.7	7.2	0.94		3.4	11.6	SE
29	9.3	3.1	7.1	0.18		4.9	13.9	SW
30	3.5	0.7	1.9	0.00		4.5	12.1	W
	8.6	-4.6	2.6	0.00		2.9	10.3	W
Sum				2.57	0.0	8	Josh DeW	ees
Avg	7.6	-1.1	2.6			Station: Ro	&D Lab	
Extreme	16.4	-6.7		0.94	0.0			

Metropolitan Water	Reclamation District of G	ireater Chicago <u> </u>	
100 East Erie Street	Reclamation District of G Chicago, IL 60611-2803	(312) 751-5600	
	3	,	
Fl	ULTON COUNTY		
		DIOCOLIDO	
	OAL REFUSE PILES WITH	BIOSOLIDS	
	OAL REFUSE PILES WITH	BIOSOLIDS	
		BIOSOLIDS	
	OAL REFUSE PILES WITH	BIOSOLIDS	
	OAL REFUSE PILES WITH	BIOSOLIDS	
	OAL REFUSE PILES WITH	BIOSOLIDS	
	OAL REFUSE PILES WITH	BIOSOLIDS	
	OAL REFUSE PILES WITH	BIOSOLIDS	
	OAL REFUSE PILES WITH	BIOSOLIDS	
	OAL REFUSE PILES WITH	BIOSOLIDS	
	OAL REFUSE PILES WITH	BIOSOLIDS	
	OAL REFUSE PILES WITH	BIOSOLIDS	
	OAL REFUSE PILES WITH	BIOSOLIDS	
	OAL REFUSE PILES WITH	BIOSOLIDS	
	OAL REFUSE PILES WITH	BIOSOLIDS	
	OAL REFUSE PILES WITH	BIOSOLIDS	
	OAL REFUSE PILES WITH	BIOSOLIDS	
	OAL REFUSE PILES WITH	BIOSOLIDS	
	OAL REFUSE PILES WITH	BIOSOLIDS	
	OAL REFUSE PILES WITH	BIOSOLIDS	
	OAL REFUSE PILES WITH	BIOSOLIDS	
	OAL REFUSE PILES WITH	BIOSOLIDS	
	OAL REFUSE PILES WITH	BIOSOLIDS	
	OAL REFUSE PILES WITH	BIOSOLIDS	
	OAL REFUSE PILES WITH	BIOSOLIDS	
	OAL REFUSE PILES WITH	BIOSOLIDS	

RECLAMATION OF COAL REFUSE PILES WITH BIOSOLIDS

Lysimeters and drainage tiles at the St. David coal refuse pile reclamation site were not sampled during the month. Locations for all lysimeters and drainage tile sampling sites are shown in <u>Figure 3</u>.

Lysimeters at the Big Ten (Morgan Mine) coal refuse pile site and the United Electric coal refuse pile site were also not sampled during the month.

METROPOLITAN WATER RECLAMATION DISTRICT OF GREATER CHICAGO

FIGURE 3

ST. DAVID COAL REFUSE PILE RECLAMATION SITE

