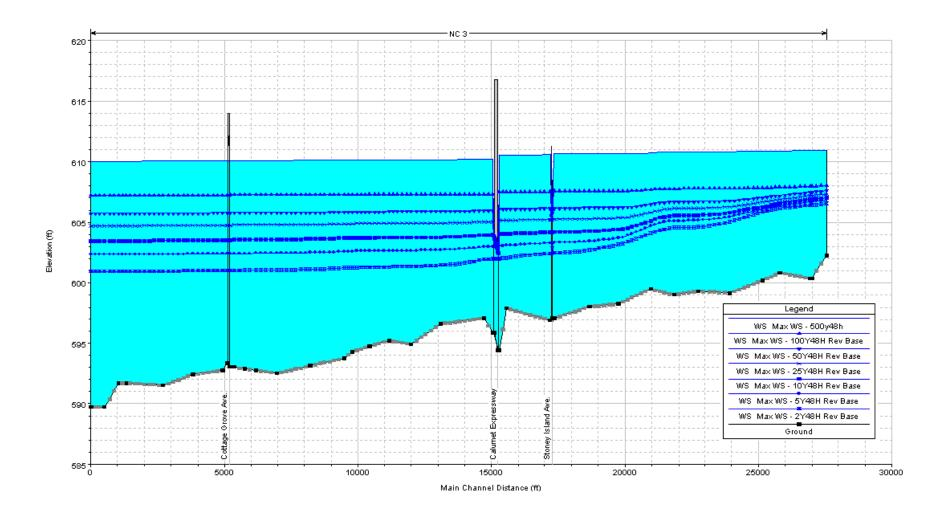
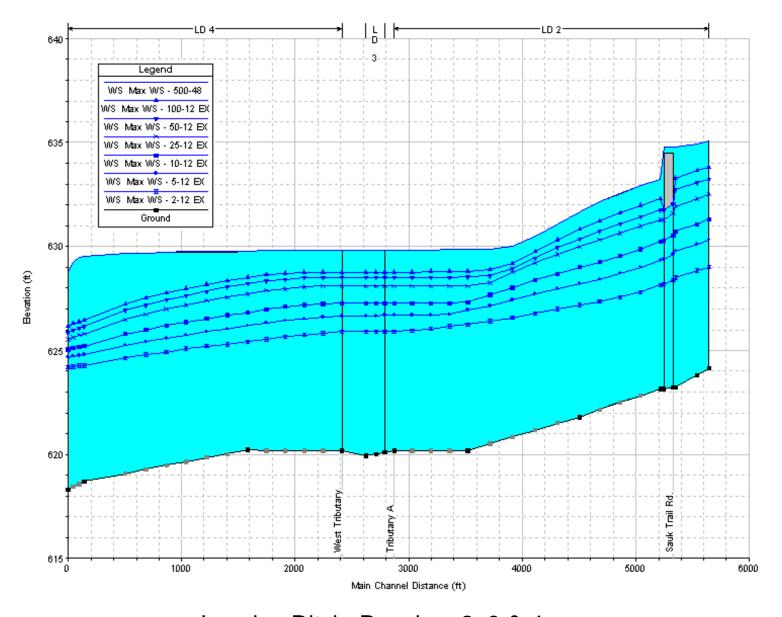


Lansing Ditch, Reach 1 800' upstream of 225th Street to confluence with Lansing Ditch East Tributary



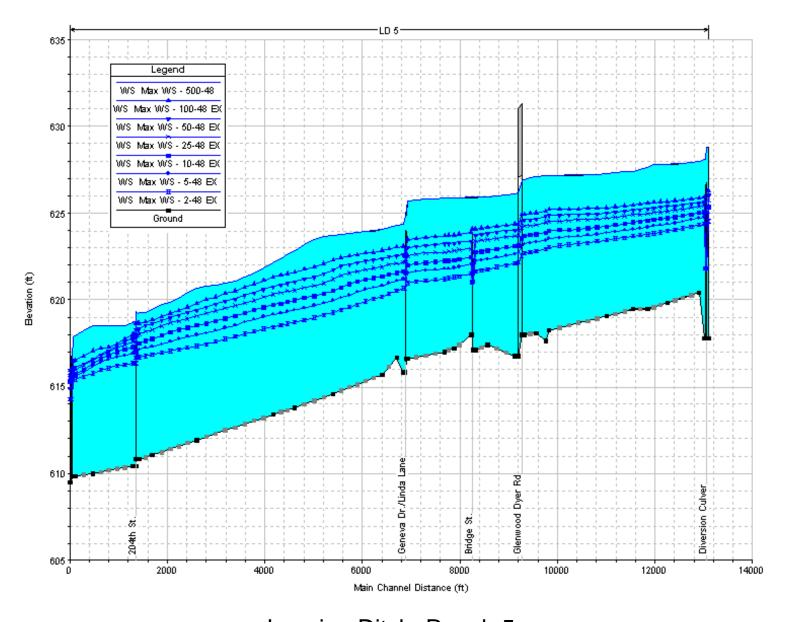
North Creek, Reach 3
Lansing Ditch Lynwood Trib. (at Torrence Ave.) to confluence with Thorn Creek



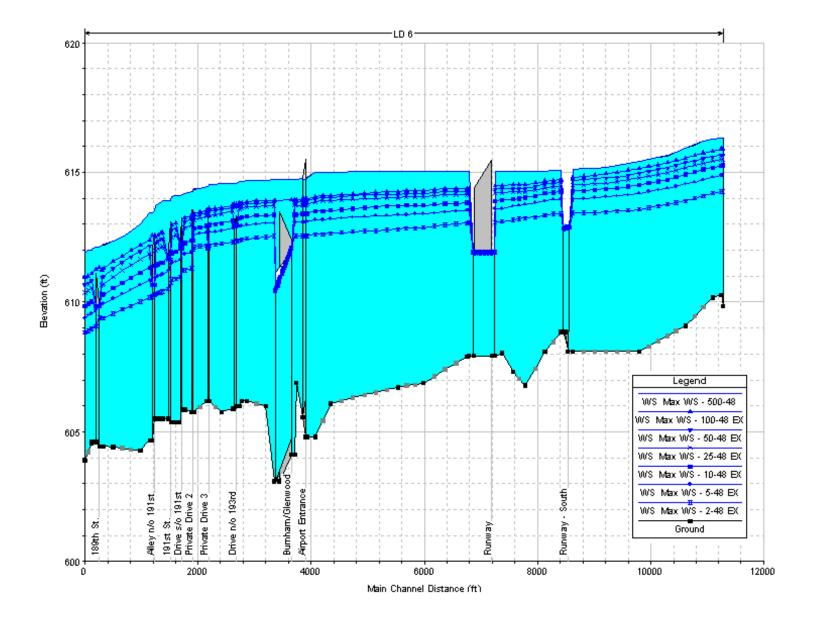
Lansing Ditch, Reaches 2, 3 & 4

Lansing Ditch East Trib. (near Torrence Ave. and Sauk Trail Rd.) to confluence with

Lansing Ditch Torrence Trib.

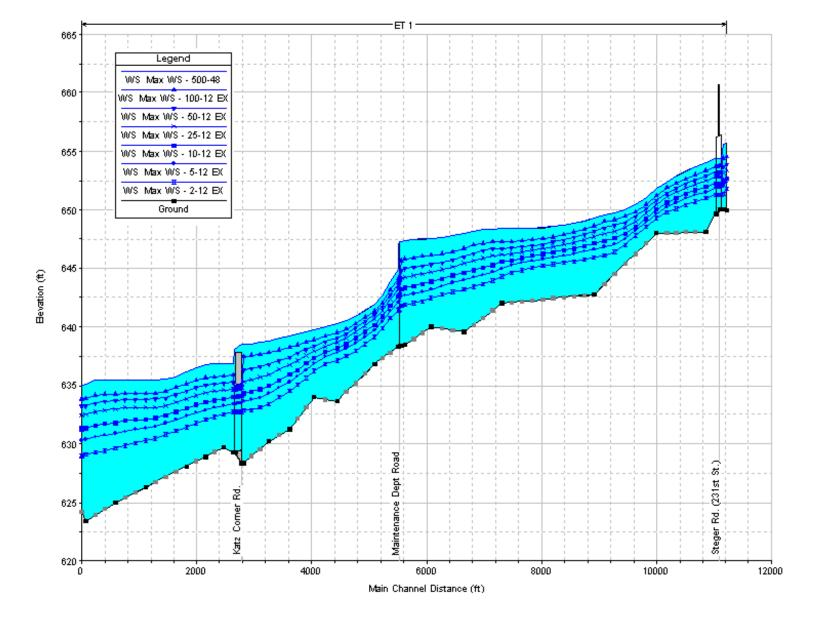


Lansing Ditch, Reach 5
Lansing Ditch Torrence Trib (downstream of railroad) to confluence with Lansing
Ditch Lynwood Trib.



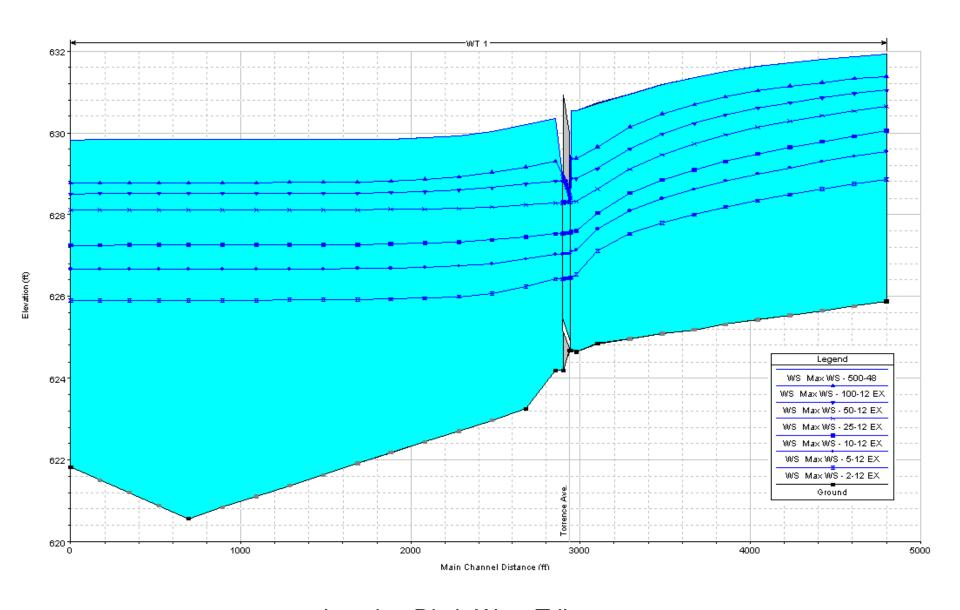
Lansing Ditch, Reach 6

Lansing Ditch Lynwood Trib. to confluence with North Creek (north of 189th Street)



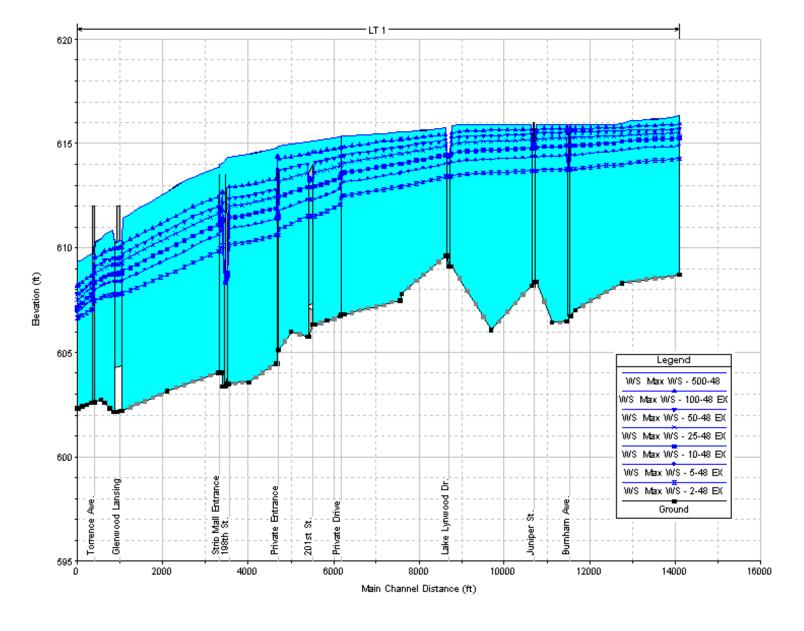
Lansing Ditch East Tributary

Steger Road to confluence with Lansing Ditch




Lansing Ditch West Tributary

900' upstream of Torrence Ave. to confluence with Lansing Ditch

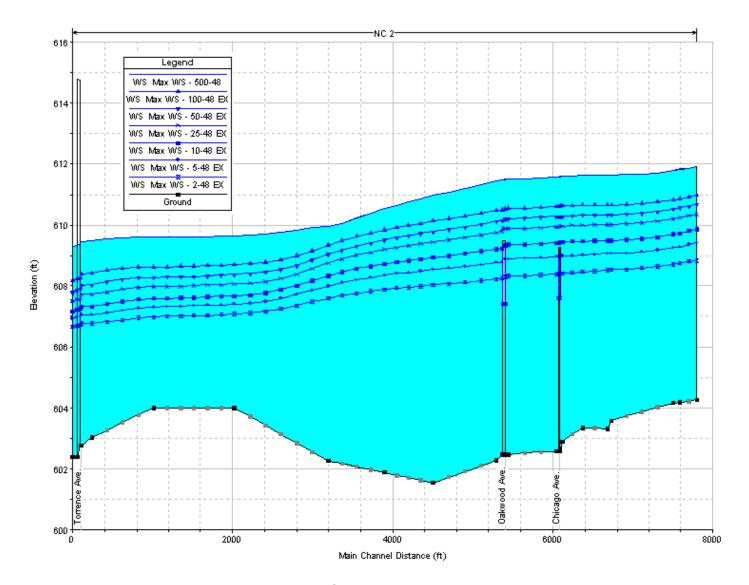


Lansing Ditch Lynwood Tributary

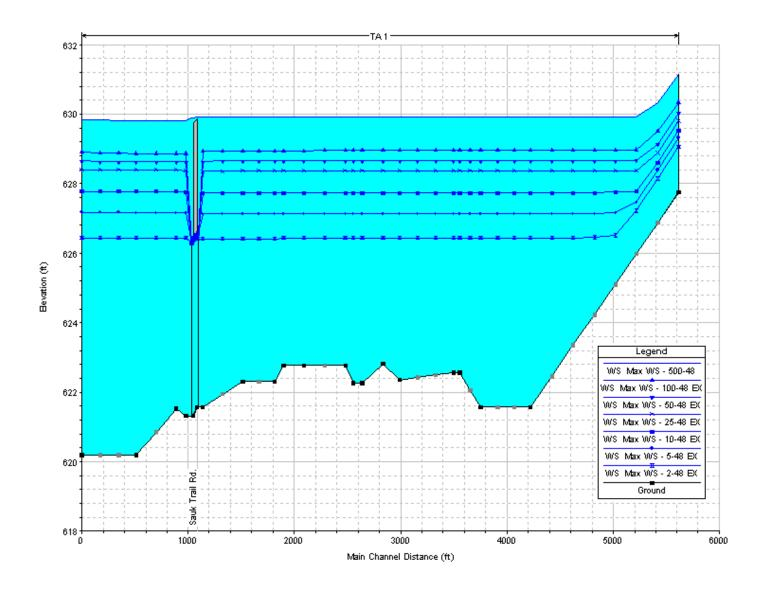
Lansing Ditch (199th St. & Kruse Rd.) to confluence with North Creek Reach 2



North Creek, Reach 1
Indiana State Line to confluence with Lansing Ditch at Burnham Ave.

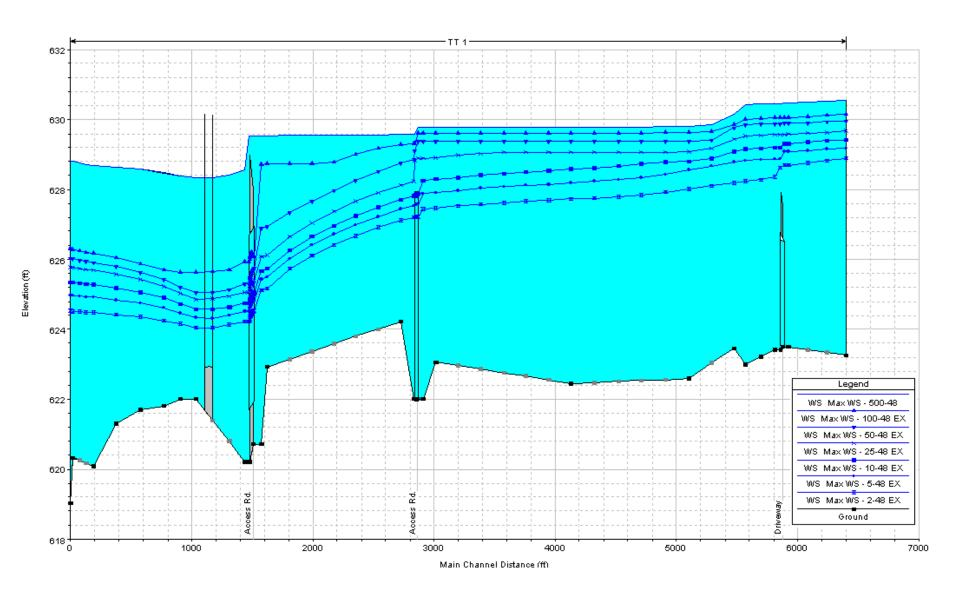


North Creek, Reach 2
Lansing Ditch at Burnham Ave. to confluence with Lansing Ditch Lynwood Tributary
at Torrence Ave.



Lansing Ditch Tributary A

Katz Corner Rd. to confluence with Lansing Ditch



Lansing Ditch Torrence Tributary

Downstream of US 30 to confluence with Lansing Ditch