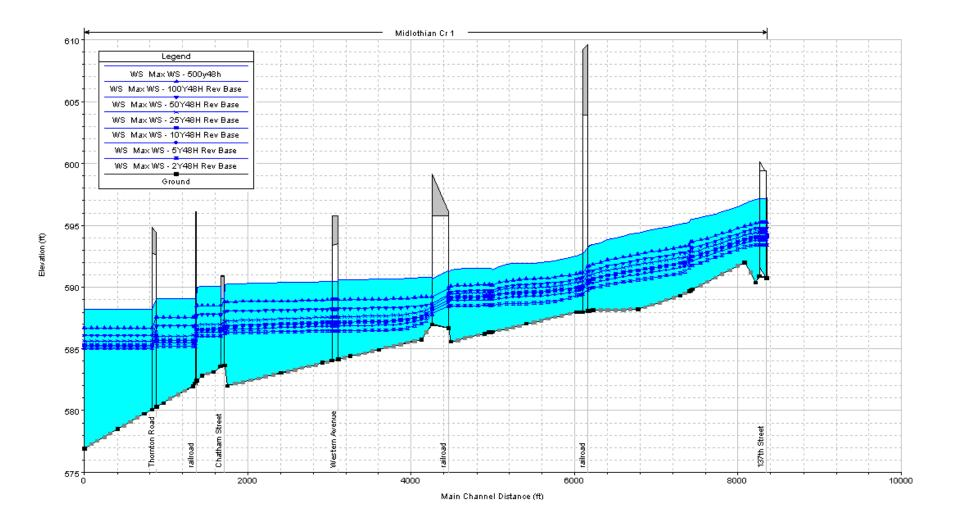
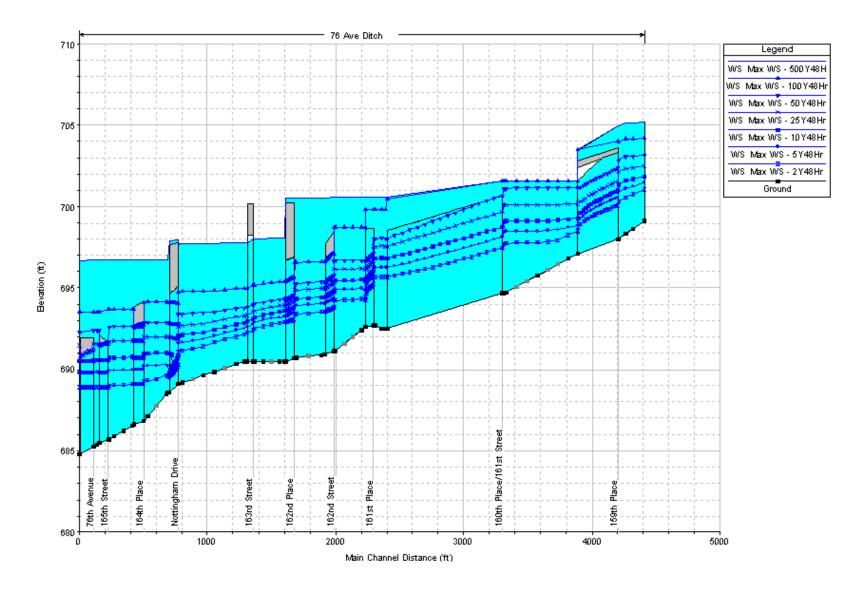


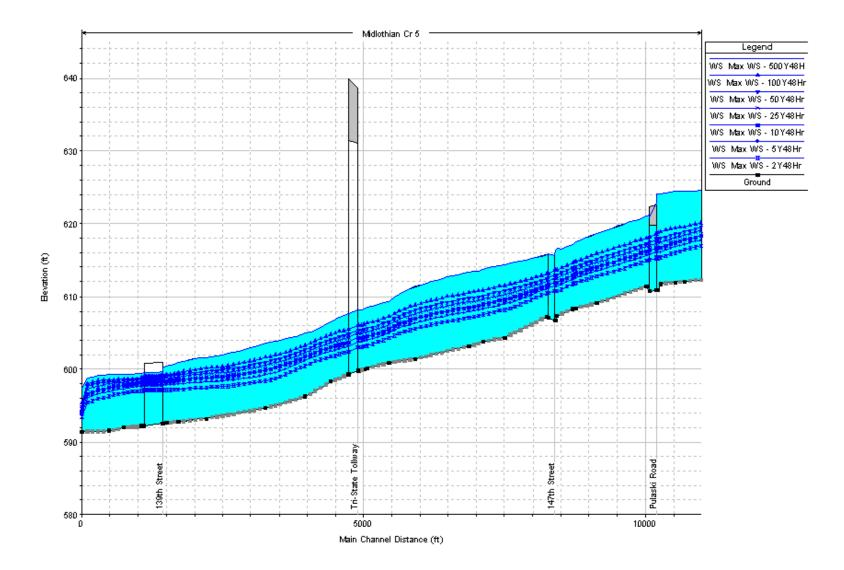
76th Avenue Ditch, Reach 1 Filsen Park Ditch to confluence with Midlothian Creek



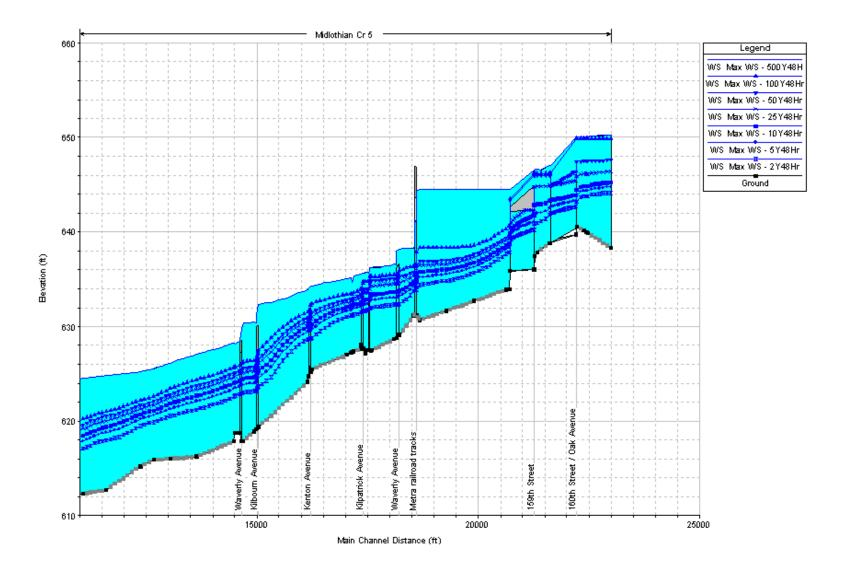
Midlothian Creek, Reach 1 Midlothian Creek Diversion Channel at 137th St. & Kedzie Ave. to confluence with Little Calumet River



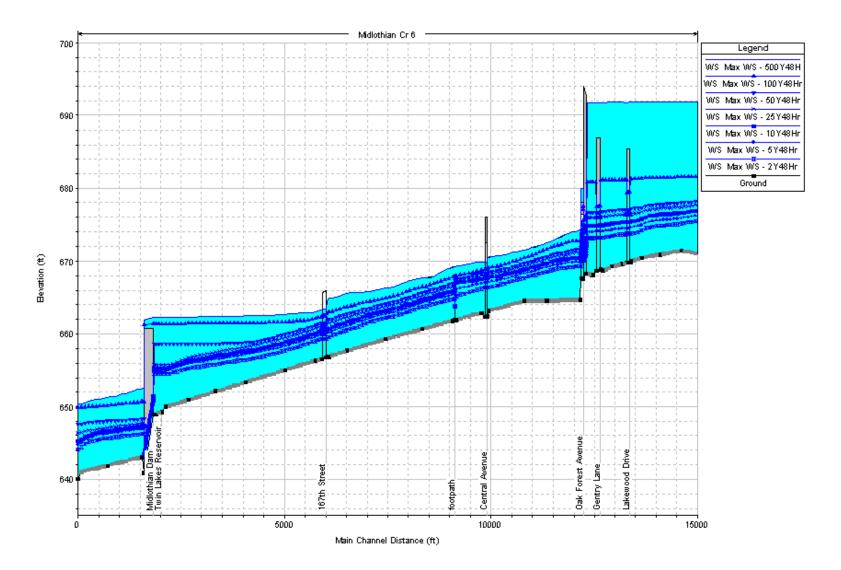
76th Avenue Ditch, Reach 2 159th Street to confluence with Filsen Park Ditch



Midlothian Creek, Reach 5 (encompassing Reaches 2,3,& 4) Pulaski Road to confluence with Midlothian Cr. Diversion Channel

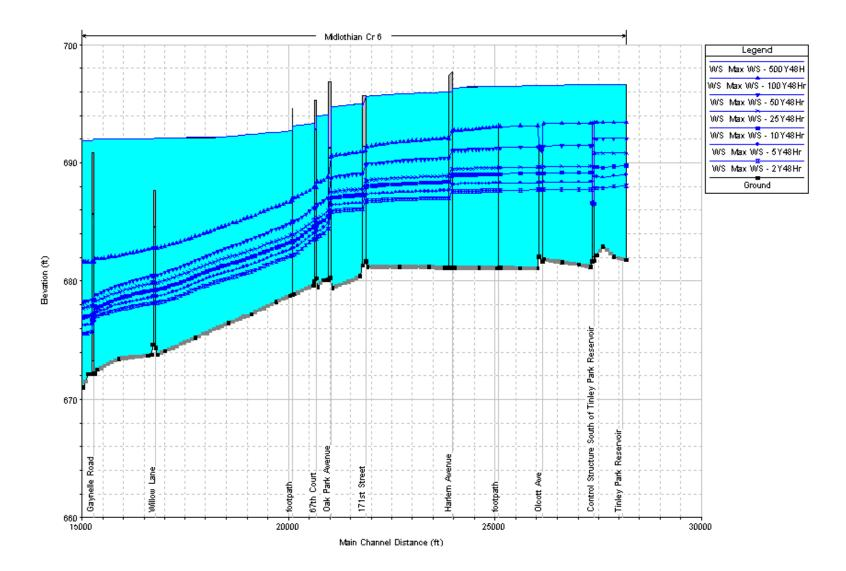


Midlothian Creek, Reach 5 (encompassing Reach 2,3 & 4) Midlothian Cr. Western Branch (at Grove Ave. & 161st St.) to upstream of Pulaski Road

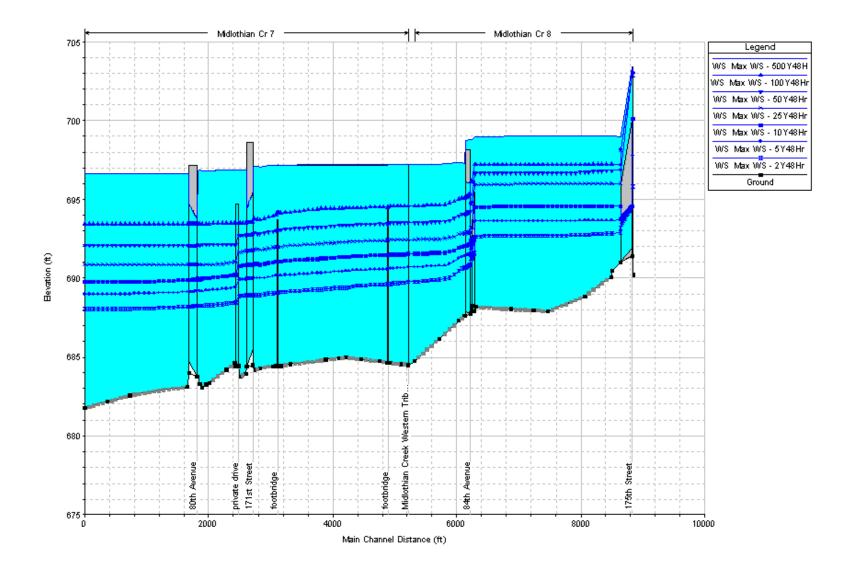


Midlothian Creek, Reach 6

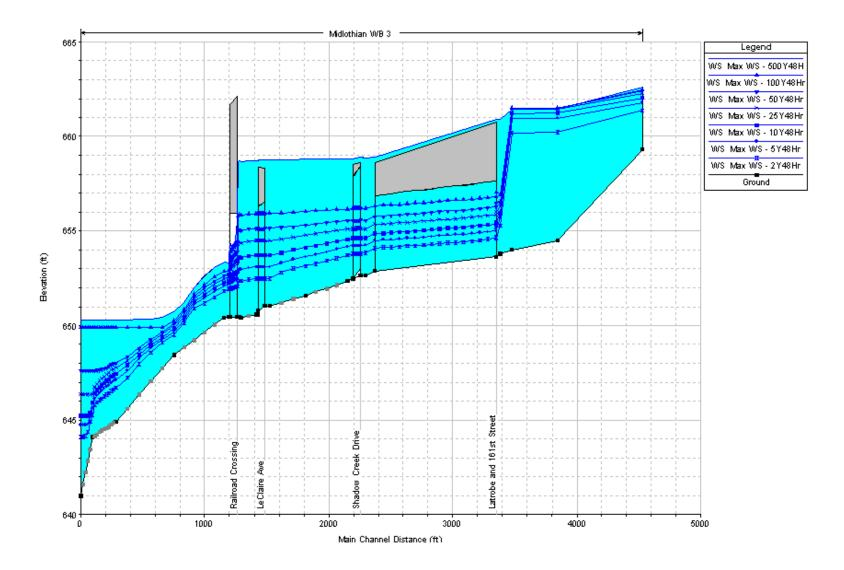
Downstream of Gaynelle Road to confluence with Midlothian Creek Western Branch at Grove Ave. & 161st Street



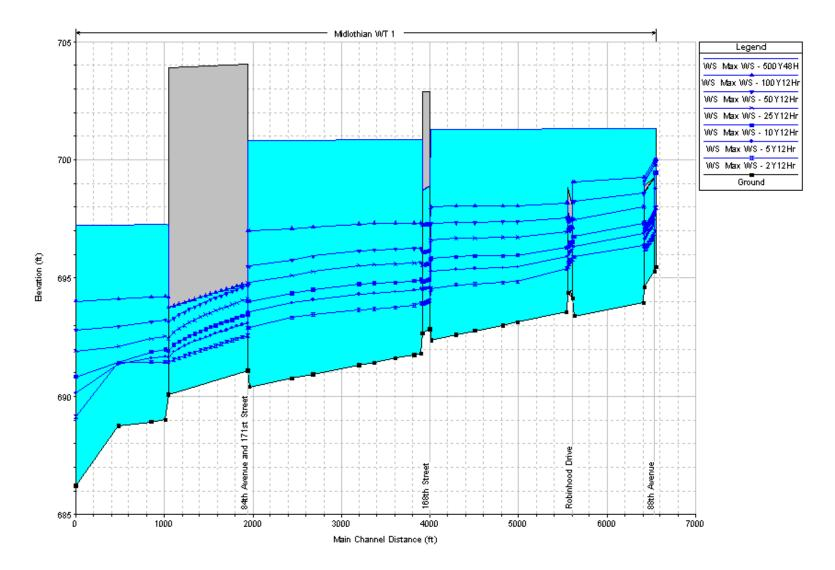
Midlothian Creek, Reach 6 76th Avenue Ditch (near 170th PI. & Ozark Ave.) to Gaynelle Road



Midlothian Creek, Reaches 7 & 8 84th Avenue and 175th Street to confluence with 76th Avenue Ditch (near 170th PI. & Ozark Ave.)

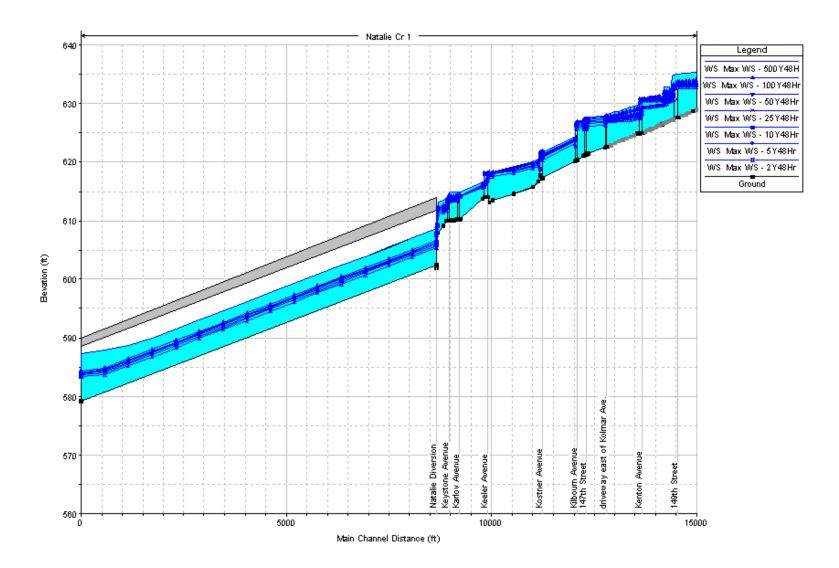


Midlothian Creek Western Branch 163rd Street and Long Avenue to confluence with Midlothian Creek at Grove Ave. & 161st Street

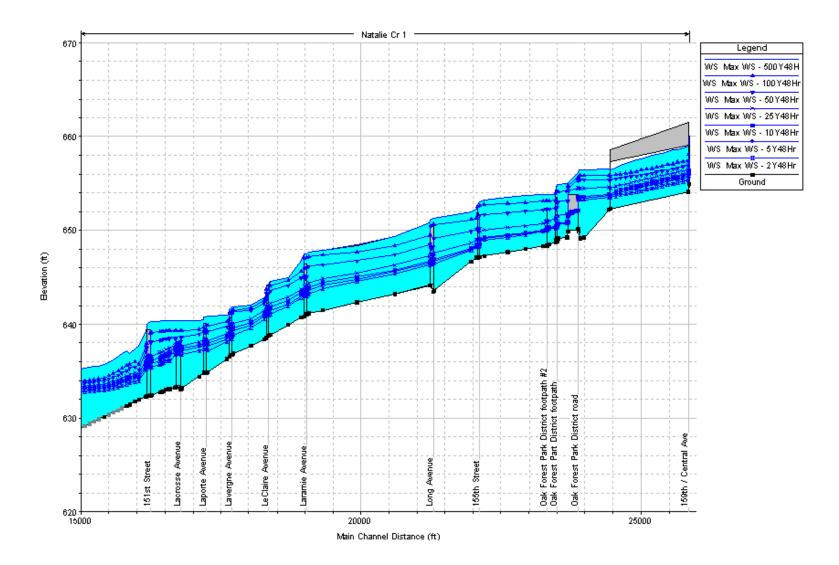


Midlothian Creek Western Tributary

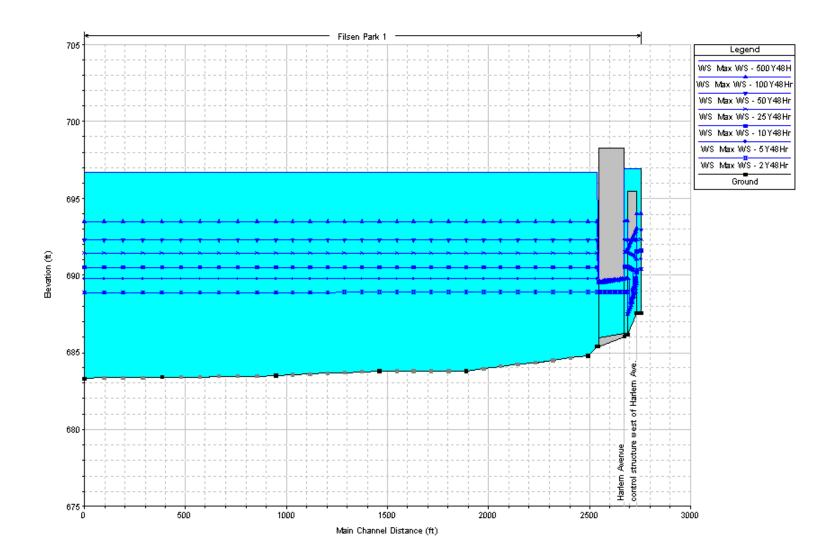
88th Avenue to confluence with Midlothian Creek (near Queen Elizabeth Lane & Queen Victoria Lane)



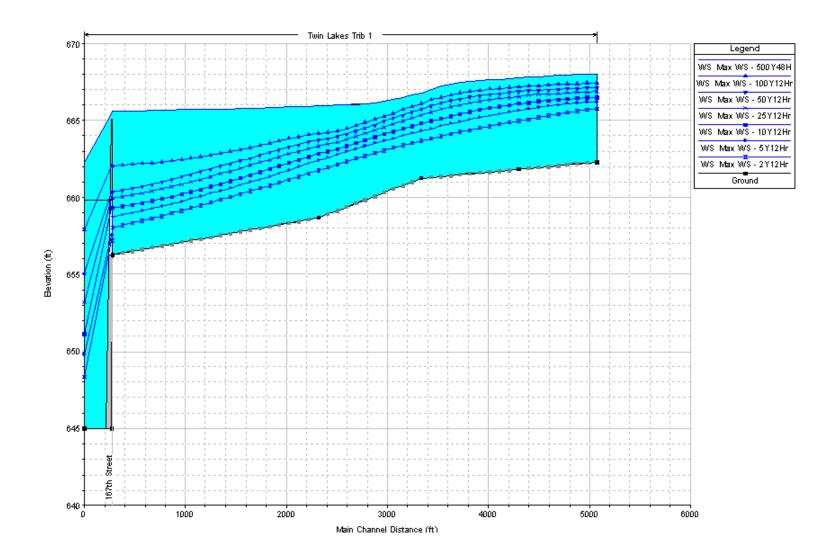
Natalie Creek d/s of Cicero Avenue to Natalie Creek Diversion Conduit



Natalie Creek 159th Street and Central Avenue to d/s of Cicero Avenue



Filsen Park Ditch Harlem Avenue to confluence with 76th Avenue Ditch



Twin Lakes Tributary I-57 Expressway to confluence with Twin Lakes Reservoir