PETITION OF VARIANCE

Per the MWRD Watershed Management Ordinance Article 11 Section 1101.3

"Every variance petition shall contain the following information including, but not limited to:"

A. The co-permittee's notarized signature on the petition

Co-Permittee:

Fresenius Kabi 2020 N Ruby Street

Melrose Park, IL 60160

I hereby consent to the filing of this petition for variance from the provisions of the Metropolitan Water Reclamation District of Greater Chicago, Watershed Management Ordinance as indicated below.

day of November, 2017

Jean Allaume, Sr. Director MP **Expansion Project**

Subscribed and sworn to before me this

CHALLAN HILL OFFICIAL SEAL Notary Public, State of Illinois My Commission Expires December 09, 2020

B. A letter of no objection to the variance request from the Permittee

See Attachment 1

C. The names and addresses of all professional consultants advising the Co-Permittee regarding the petition

Thomas Petermann, PE George Dreger, PE Patrick Dimmer, PE Eriksson Engineering Associates, Ltd. 145 Commerce Drive, Suite A Grayslake, IL 60030 Ph: 847.223.4804

D. The address(es), plat of survey, and legal description of the Site.

Addresses:

2020 Ruby Street Melrose Park, IL 60160

Plat of Survey:

See Attachment 2: Final Plat of Subdivision prepared by V3 Companies

Legal Description:

Parcel 1

Previous PINs: 12-33-400-026, 12-33-400-033, 12-33-400-037, 12-33-400-038, 12-33-400-050, 12-33-400-064, 12-33-400-066, 12-33-400-067, 12-33-400-094, 12-33-400-095

Previous Addresses: 2010 Ruby Street, 2020 Ruby Street, 2050 Ruby Street, 2020 Hawthorne Avenue, 2085 Hawthorne Avenue, 2089 Hawthorne Avenue:

That Part Of The West 1235.10 Feet Of The Southeast Fractional Quarter Of Section 33, Township 40 North, Range 12 East Of The Third, Principal Meridian Described As Follows:

Beginning At A Point On The East Line Of The West, 1235.10 Feet Of Said Southeast Fractional Quarter, 99.00 Feet South Of The North Line Of Said Southeast Fractional Quarter; Thence South 02 Degrees 04 Minutes 44 Seconds East Along Said East Line, 1232.68 Feet; Thence South 87 Degrees 55 Minutes 16 Seconds West, 338.50 Feet; Thence North 02 Degrees 04 Minutes 44 Seconds West, 35.00 Feet; Thence North 10 Degrees 36 Minutes 32 Seconds West, 121.35 Feet To The East Line Of The West 878.60 Feet Of Said Southeast Fractional Quarter; Thence South 02 Degrees 04 Minutes 44 Seconds East Along Said Line, 155.01 Feet; Thence South 87 Degrees 55 Minutes 16 Seconds West, 34.50 Feet To The East Line Of The West 844.10 Feet Of Said Southeast Fractional Quarter; Thence North 02 Degrees 04 Minutes 44 Seconds West Along Said Line, 76.36 Feet; Thence South 03 Degrees 57 Minutes 55 Seconds West, 170.95 Feet To A Line 1106.00 Feet North Of The North Line Of North Avenue; Thence South 87 Degrees 55 Minutes 16 Seconds West Along Said Line, 352.00 Feet To The East Line Of The West 474.10 Feet Of Said Southeast Fractional Quarter; Thence North 02 Degrees 04 Minutes 44 Seconds West Along Said Line, 1331.28 Feet The South Line Of The North 99.00 Feet Of Said Southeast Fractional Quarter; Thence North 88 Degrees 17 Minutes 41 Seconds East, 761,02 Feet To The Place Of Beginning Containing 22.2995 Acres, More Or Less; All In Cook County, Illinois.

Parcel 2:

Previous PINs: 12-33-400-038

That Part Of The West 1235.10 Feet Of The Southeast Fractional Quarter Of Section 33, Township 40 North, Range 12 East Of The Third Principal Meridian Described As Follows:

Commencing At A Point On The East Line Of The West 1235.10 Feet Of Said Southeast Fractional Quarter, 99.00 Feet South Of The North Line Of

Said Southeast Fractional Quarter; Thence South 02 Degrees 04 Minutes 44 Seconds East Along Said East Line, 1232.68 Feet; Thence South 87 Degrees 55 Minutes T& Seconds West, 338.50 Feet; Thence North 02 Degrees 04 Minutes 44 Seconds West, 35.00 Feet; Thence North 10 Degrees 36 Minutes 32 Seconds West, 121.35 Feet To The East Line Of The West 878.60 Feet Of Said Southeast Fractional Quarter; Thence South 02 Degrees 04 Minutes 44 Seconds East Along Said Line, 155.01 Feet To The Place Of Beginning; Thence Continuing South 02 Degrees 04 Minutes 44 Seconds East, 586.99 Feet; Thence South 87 Degrees 55 Minutes 16 Seconds West, 13.50 Feet; Thence South 02 Degrees 04 Minutes 44 Seconds East, 212.65 Feet To A Line 400.00 Feet North Of The North Line Of North Avenue; Thence South 87 Degrees 55 Minutes 16 Seconds West Along Said Line, 21.00 Feet To The East Line Of. The West 844.10 Feet Of Said Southeast Fractional Quarter; Thence North 02 Degrees 04 Minutes 44 Seconds West Along Said Line, 799.64 Feet; Thence North 87 Degrees 55 Minutes 16 Seconds East, 34.50 Feet To The Place Of Beginning Containing 0.5674 Acres, More Or Less; All In Cook County, Illinois.

E. The names and address(es) of all Owners of Record within two-hundred fifty (250) feet of the Site

See Attachment 3

F. The specific features(s) of the proposed Development that requires a Variance

The proposed building is located partially inside the regulatory Silver Creek floodplain. A Conditional Letter of Map Revision basin on Fill (CLOMR-F) was obtained from FEMA on June 02, 2017. A FEMA Letter of Map Revision based on Fill (LOMR-F) will be applied for after the filling of the building pad. The LOMR-F will remove the proposed building from the floodplain as well as the associated Flood Insurance Mandate. Submittal for the LOMR-F requires the inclusion of the as-built grading conditions to verify that the building area has been elevated above the flood protection The MWRD requirement restricting the construction of a building until the LOMR-F is approved by FEMA poses a potentially excessive construction delay prior to vertical building construction because of potentially lengthy FEMA review durations. indicated that disaster relief if the agencies top priority, and given the number and severity of disasters at which FEMA is still deployed and providing aid, the duration of the FEMA LOMR-F review is uncertain. Note that FEMA nor the NFIP community require the issuance of a LOMR-F prior to building construction. This restriction is purely an MWRD requirement.

G. The specific provision(s) of this Ordinance from which a Variance is being requested and the precise variation being sought.

A Variance from Article 6 Section 602.17

"If a LOMR is required by FEMA, no building construction shall take place until the approved LOMR is issued by FEMA"

is requested to allow for building construction to proceed prior to the approval of the LOMR-F from FEMA. This Variance will allow construction to proceed in a timely manner, thereby minimizing the duration of

necessary erosion control practices and erosion risk of the site and allows more immediate production of the medical devices and pharmaceuticals that will be manufactured within the facility.

H. A detailed statement of the characteristics of the Development that prevent it from complying with this Ordinance

The proposed building is located partially inside and partially outside of the Silver Creek floodplain. In accordance with NFIP (local) and MWRD requirements, the elevating of the building floor above the Flood Protection Elevation has been incorporated into the design of the site. This elevating of the building floor ensures that the building is reasonably safe from flooding and allows the building to qualify for a reduced flood insurance premium. Furthermore, the approval of a LOMR-F by FEMA would result in the removal the Federal Flood Insurance Mandate from the building

The intended filling of the floodplain and associated Conditional Letter of Map Revision based on Fill (CLOMR-F) was approved by FEMA on June 02, 2017. Per MWRD requirements, this CLOMR-F allows for the filling of the site and the construction of associated compensatory storage and storm water management facilities, but does not allow for the construction of the above-grade structure. Per FEMA and NFIP requirements, no such restriction applies to LOMR-F submittals. Conversely, it is common to apply for the LOMR-F at the time of substantial completion of the building.

The earth moving effort is currently underway to elevate the building site above the floodplain, as well as construction of the compensatory storage and storm water management facilities. Upon completion of these operations, the as-built grading will be submitted to FEMA for their review in conjunction with the LOMR-F application.

In the essence of expediting the construction timeline and to minimize the duration of site disturbance within the floodplain, Fresenius Kabi is requesting a Variance from the MWRD WMO to allow construction of the building shell prior to final approval of the LOMR-F from FEMA. It should be noted that FEMA has no such restriction on the construction of structures within the floodplain as the LOMR-F approval is only necessary prior to the purchase of flood insurance for the structure. With the granted Variance, all construction remains in conformance with NFIP requirements for construction within a floodplain.

The Owner's risk for constructing the building prior to FEMA approval of the LOMR-F lies solely in the Federal Flood Insurance Mandate and the potential premium cost of flood insurance purchasing. There are no other risks associated with FEMA's rejection of the LOMR-F. Fresenius Kabi accepts this risk of maintaining the Flood Insurance Mandate in the event that the LOMR-F is not approved by FEMA.

An additional consideration for this request is that the subject Project entails obtaining a LOMR-F and not a LOMR from FEMA. A LOMR results in a change to the flood protection elevation. Without confirmation from FEMA relating to the official flood elevation, construction of a building above the flood elevation puts the building at greater risk of not being "reasonably safe from flooding". In addition, a changed flood elevation could potentially impact buildings beyond the subject property. The fact

the a LOMR-F does not result in a change to the Flood Protection Elevation minimizes limits the risk to only the subject parcel. Additionally, the verification of the as-built grading (or floor elevation in most cases) is adequate to ensure that the building is reasonably safe from flooding with no further analysis required to be performed.

A detailed statement of the minimum variance of the provisions of this
 Ordinance that would be necessary to permit the proposed construction or
 development

A Variation allowing for the construction of the Building shell upon the MWRD's and Village of Melrose Park's review and approval of the as-built compensatory storage and storm water management facilities, but prior to FEMA's issuance the LOMR-F. This allows for construction to progress negating any delay caused by FEMA review durations. This will also ensure the proper building elevation and compensatory storage volume is present prior to proceeding. The Owner's risk associated with this procedure is strictly the mandatory purchase of flood insurance under the conditions of the Flood Insurance Mandate and the potential cost of associated flood insurance. This risk will be negated by verification of the building pad and floor elevation prior to vertical building construction.

J. A detailed statement describing how the requested Variance satisfies each of the criterion provided in Section 1103.1 of this Ordinance

Section 1103.1

The District may grant a variance when it is consistent with the general purpose and intent of this Ordinance and when the development meets the requirements as specified in § 501.1 of this Ordinance and all of the following conditions:

a) Granting the Variance shall not alter the essential character of the area involved, including existing stream uses

The proposed building is located within an industrial portion of the Village of Melrose Park. All compensatory storage and storm water management facilities will be in place prior to construction of the building structure in conformance with FEMA NFIP requirements.

b) Failure to grant the Variance would create an exceptional hardship on the Co-Permittee; economic hardship of the Co-Permittee alone shall not constitute exceptional hardship

Failure to grant the requested Variance would result in the extension of the temporary site condition until FEMA has completed their review of the site as-built condition of the Mass Grading operations. The length of this delay is unknown as FEMA has indicated that the Department's primary focus is on Disaster Relief and that permit approvals are a secondary priority. As such, the duration of their review is directly impacted by the number and severity of natural disasters that have recently occurred and require FEMA support.

This delay in construction operations will prolong the duration of necessary erosion control measures needed in the flood protection area. This increases the erosive potential of the site by prolonging the temporary site conditions during construction. The erosion control measures employed at the site minimize the risk as much as possible, but the completion of construction and the installation permanent stabilization across the site provides the greatest extent of erosion protection.

Additionally, the product manufactured within this facility includes pharmaceuticals and medical devices used to care for critically and chronically ill patients inside and outside the hospital. The potential delay in construction has a direct bearing on this facilities ability to provide necessary life saving medicines for the medical community.

c) The relief requested is the minimum necessary and there are no means other than the requested Variance by which the alleged hardship can be avoided or remedied to a degree sufficient to permit the reasonable continuation of the Development

It is our belief that the Variance requested is the minimum necessary to allow for the reasonable continuation of construction.

d) The Co-Permittee's circumstances are unique and do not represent a general condition or problem

Given the resent natural disasters and the fact that FEMA staff remains heavily deployed across the southern United States and Puerto Rico, we believe the potential time frame for FEMA approval to be uniquely and abnormally long.

Additionally, the product manufactured within this facility includes pharmaceuticals and medical devices used to care for critically and chronically ill patients inside and outside the hospital. Because of the nature of the product manufactured within the facility, it is our belief that the potentially life saving products to be manufactured within this facility warrants a timely construction timeline to better serve the medical community.

e) The Development is exceptional when compared to other developments that have met the provisions of this Ordinance

As stated in (d), it is our belief that the current degree of FEMA deployments and the medically significant nature of the product to be manufactured within this facility make this Development exceptional in comparison to other Developments that may have satisfied the requirements of the Ordinance.

Additionally, it is our belief that the intent of this Ordinance section applies to LOMR and not LOMR-F applications. LOMR-F applications have only an insurance mandate/rate implication to the effected property whereas LOMR applications have implications to the BFE that

are more likely to impact adjacent parcels not owned by the Development.

f) A Development proposed within a flood protection area could not be constructed if it were located outside the flood protection area.

We acknowledge that if this property were located outside the flood protection area that this Variance Request would not be necessary. The construction delay resulting from the MWRD's restrictions on construction within a flood protection area are the direct need for this Variance request. Note that there are no FEMA or NFIP requirements mandating the issuance of a LOMR-F. Additionally, when applied for, it is common for the LOMR-F submittal to include the Elevation Certificate necessary to certify the floor elevation of the structure relating to the purchase of flood insurance. This Elevation Certificate cannot be submitted until after substantial completion of the building. Had this project included a LOMR (as opposed to a LOMR-F), we would concur with the restriction on Construction until the LOMR approval is obtained from FEMA.

g) The Co-Permittee's circumstances are not self-imposed

Fresenius Kabi has owned the subject property since prior to the MWRD's WMO being in effect. At the time of property purchase, no agency had such restrictions on the construction of structures within the floodplain until approval of a LOMR-F. FEMA and NFIP requirements do not restrict the construction of buildings within a floodplain. They only indicate the criteria for obtaining reduced flood insurance premiums.

Additionally, the potentially extended FEMA review time caused by the Agency's extensive disaster deployment this year is beyond the control of the Co-Permittee.

- h) Granting the variance shall not result in any of the following:
 - Increase in the regulatory floodplain elevation, unless a CLOMR is issued by FEMA;

The filling of the floodplain has been mitigated by the installation of compensatory storage. No increase in the floodplain elevation would result from approval of this Variance. A CLOMR-F was issued by FEMA on June 02, 2017. Note that a LOMR-F (and not a LOMR) will be applied for in conjunction with this project.

2) Additional threats to public safety;

No additional threats to public safety will result from approval of this Variance.

3) Extraordinary public expense;

No public expense will result from approval of this Variance.

4) Nuisances, fraud, or victimization of the public, or;

No nuisances, fraud or victimization of the public will result from approval of this Variance.

5) Conflict with existing laws or ordinances

The requested Variance is in conformance with existing laws, as well as FEMA/NFIP requirements, relating to floodplain development. The criteria to which the building has been designed conform to the lowest flood insurance rate obtainable through FEMA.

Attachments:

- 1: Letter of No Objection (Village of Melrose Park Prospect Permittee)
- 2: Plat of Subdivision
- 3: List of Properties Within 250' of the Site
- 4: Notice of Petition (copy) to be mailed by Co-Permittee to property owners in Attachment 3
- 5: Notice of Petition to be placed (by Co-Permittee) in a Cook County newspaper with a general circulation in the vicinity of the Site.
- 6: Copy of FEMA CLOMR-F approval

Ronald M. Serpico MAYOR





Mary Ann Paolantonio Salemi **CLERK**

Anthony N. Abruzzo Arturo J. Mota Jaime Anguiano Anthony J. Prignano

Cathy Cossident Italia Mary Ramirez Taconi

November 29, 2017

The Metropolitan Water Reclamation District of Greater Chicago Local Sewer Systems Section 111 East Erie Street 6th Floor - Permits Chicago, Illinois 60611

Re:

Fresenius Kabi

2020 N Ruby Street Melrose Park, Illinois

To Whom It May Concern:

A Variance from the MWRD Watershed Management Ordinance, Article 6, Section 602.17 is being sought, to allow for building construction to proceed prior to the approval of the LOMR-F from FEMA. This variance if granted is acceptable as far as the Village is concerned.

Respectfully submitted,

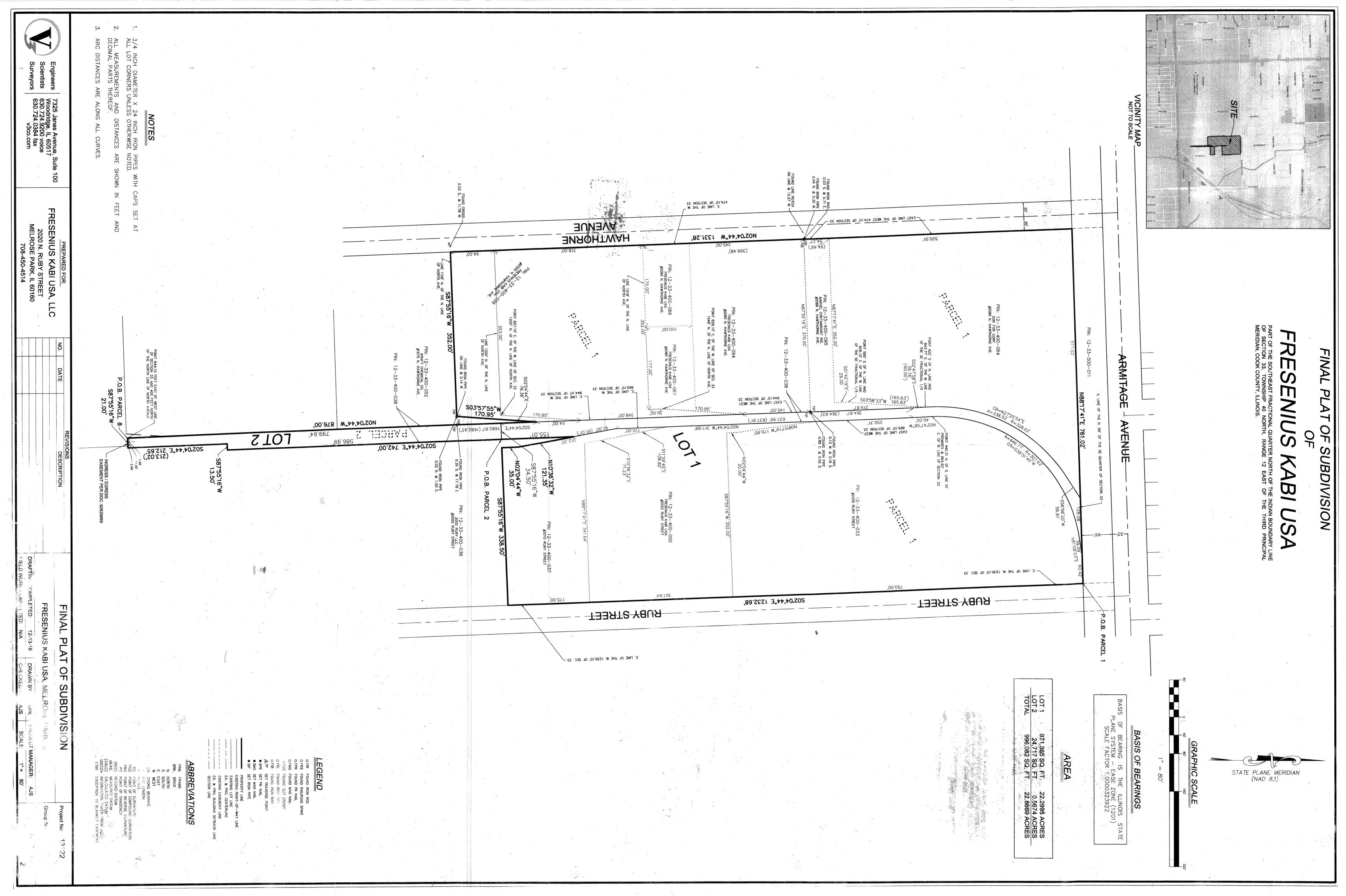
VILLAGE OF MELROSE PARK

Ralph Sorce, Building Commissioner

Cc: Edwin L. Stoelinga, P.E., Edwin Hancock Engineering Co.

Gary Marine, Director of Public Works

Patrick Dimmer, PE, Eriksson Engineering Associates, Ltd.




S ENIUS ス W US.

00-026 00-033 00-037

AS OWNER CAUSED THE SAME TO BE SURVEYED, I, FOR THE USES AND PURPOSES HEREIN STATUTE. SAID OWNER DOES HEREBY AME UNDER THE STYLE AND TITLE OF


THE CONSTRUCTION OF THE CONSTRUCTION OF THE RACE WATER DRAINAGE AT THE COLLECTION AND AND THE DEPOSITED ON THE ATIONS AS MAY CAUSE CONSTRUCTION OF THE

2017



STATE OF ILLINOIS

COUNTY AND STATE, I



MAYOR'S CERTIFICATE

ROAD A. MAYOR OF THE VILLAGE OF MELROSE PARK, AT THE SUBDIVIDED PLAT WAS PRESENTED TO AND BY THE BOARD OF TRUSTEES AT ITS MEETING HELD ON 2017.

ICATE AS TO SPECIA

3/8 DAY

STATE OF ILLINOIS

MARY AN ILL
MELROSE PARK, AN ILL
SUBDIVIDED PLAT WAS
SOARD OF TRUSTEES A
REQUIRED BOND OR OPPOVISION HAS BEEN IN
THE IMPROVEMENTS RE

OF THE VILLAGE OF CERTIFIES THE SUBDIVAND HAVE BEEN APPR MELROSE IVIDED PL OVED BY

DATED AT (005 JAN 22

7325 Janes Avenue, S Woodridge, IL 60517 630.724.9200 voice 630.724.0384 fax v3co.com

LAND SURVEYOR NO. I NOVEMBER 30, 2018. DIS, LTD. PROFESSION. ER EXPIRES APRIL 30.

12013\13122\Drawinas\ACAD\VP04.1\FNL13122:dwa. 12/19/2016 3:44-11 PM. skoleva

SURVEYOR

1787529115

Dave 15,17

E

Y CLERK OF COOK COUNTY, ILLINOIS, QUENT GENERAL TAXES, NO UNPAID D TAXES AND NO REDEEMABLE TAX THE SUBDIVIDED PLAT.

347

) 88

THIS IS TO CERTIFY THAT I, ANTHONY J. STRICKLAND, ILLINOIS PROFESSIONAL 3437, HAVE SURVEYED AND SUBDIVIDED THE FOLLOWING DESCRIBED PROPERT

BEGINNING AT A POINT ON THE EAST LINE OF THE WEST 1235.10 FEET OF SAID SOUTHEAST FRACTIONAL QUARTER, 99.00 FEET SOUTH OF THE NORTH LINE OF SAID SOUTHEAST FRACTIONAL QUARTER; THENCE SOUTH 02 DEGREES 04 MINUTES 44 SECONDS EAST ALONG SAID EAST LINE, 1232.68 FEET; THENCE SOUTH 70 DEGREES 04 MINUTES 44 SECONDS WEST, 338.50 FEET; THENCE NORTH 10 DEGREES 36 MINUTES 32 SECONDS WEST, 121.35 FEET TO THE EAST LINE OF THE WEST 878.60 FEET; THENCE SOUTHEAST FRACTIONAL QUARTER; THENCE SOUTH 02 DEGREES 04 MINUTES 44 SECONDS EAST ALONG SAID LINE, 155.01 FEET; THENCE SOUTH 02 DEGREES 55 MINUTES 44 SECONDS WEST, 34.50 FEET; THENCE SOUTH 02 DEGREES 55 MINUTES 16 SECONDS WEST, 34.50 FEET; THENCE NORTH 02 DEGREES 57 MINUTES 44 SECONDS WEST, 34.50 FEET; THENCE SOUTH 03 DEGREES 57 MINUTES 58 SECONDS WEST, 170.95 FEET TO A LINE 1106.00 FEET; THENCE SOUTH 87 DEGREES 58 MINUTES 16 SECONDS WEST ALONG SAID LINE, 352.00 FEET TO THE EAST LINE OF THE WEST 474.10 FEET OF SAID SOUTHEAST FRACTIONAL QUARTER; THENCE NORTH 02 DEGREES 04 MINUTES 46 SECONDS WEST ALONG SAID LINE, 352.00 FEET TO THE EAST LINE OF THE WEST 474.10 FEET OF SAID SOUTHEAST FRACTIONAL QUARTER; THENCE NORTH 02 DEGREES 04 MINUTES 44 SECONDS WEST ALONG SAID LINE, 352.00 FEET TO THE EAST LINE OF THE WEST 474.10 FEET OF SAID SOUTHEAST FRACTIONAL QUARTER; THENCE NORTH 05 DEGREES 04 MINUTES 44 SECONDS WEST ALONG SAID LINE, 352.00 FEET TO THE EAST LINE OF THE WEST 474.10 FEET OF SAID SOUTHEAST FRACTIONAL QUARTER; THENCE NORTH 05 DEGREES 05 MINUTES 44 SECONDS WEST ALONG SAID LINE, 352.00 FEET TO THE DEGREES 07 MINUTES 41 SECONDS SAID SOUTHEAST FRACTIONAL QUARTER; THENCE NORTH 05 DEGREES 07 MINUTES 41 SECONDS SAID SOUTHEAST FRACTIONAL QUARTER; THENCE NORTH 05 DEGREES 07 MINUTES 41 SECONDS EAST, 761.02 FEET TO THE PLACE OF BEGINNING CONTAINING 22.2995 ACRES, MORE OR LESS; ALL IN COOK COUNTY, ILLINGS HAT PART OF THE WEST 1235.10 FEET OF THE SOUTHEAST FRACTIONAL QUARTER OF SECTION 33

PART OF THE WEST 1235.10 FEET OF THE SOUTHEAST FRACTION USHIP 40 NORTH, RANGE 12 EAST OF THE THIRD PRINCIPAL MERID AN DESCRIBED AS FOLL

COMMENCING AT A POINT ON THE EAST LINE OF THE WEST 1235.10 FEET OF SAID SOUTHEAST FRACTIONAL QUARTER, 99.00 FEET SOUTH OF THE NORTH LINE OF SAID SOUTHEAST FRACTIONAL QUARTER; THENCE SOUTH 02 DEGREES 04 MINUTES 44 SECONDS EAST ALONG SAID EAST LINE, 1232.68 FEET; THENCE SOUTH 87 DEGREES 55 MINUTES 16 SECONDS WEST, 35.00 FEET; THENCE NORTH 10 DEGREES 36 MINUTES 32 SECONDS WEST, 121.35 FEET TO THE EAST LINE OF THE WEST 878.60 FEET; THENCE SOUTH 82 DEGREES 04 MINUTES 44 SECONDS WEST, 35.00 FEET; THENCE SOUTH 02 DEGREES 04 MINUTES 44 SECONDS EAST ALONG SAID LINE, 155.01 FEET TO THE PLACE OF BEGINNING; THENCE CONTINUING SOUTH 02 DEGREES 04 MINUTES 44 SECONDS EAST SECONDS WEST, 13.50 FEET; THENCE SOUTH 02 DEGREES 04 MINUTES 55 MINUTES 16 SECONDS WEST ALONG SAID LINE, 21.00 FEET TO THE NORTH OF THE NORTH LINE OF NORTH AVENUE; THENCE SOUTH 87 DEGREES 55 MINUTES 16 SECONDS WEST ALONG SAID LINE, 21.00 FEET TO THE EAST LINE OF THE WEST 844.10 FEET OF SAID SOUTHEAST FRACTIONAL QUARTER; THENCE NORTH 02 DEGREES 04 MINUTES 16 SECONDS WEST ALONG SAID LINE, 799.64 FET THENCE NORTH 87 DEGREES 04 MINUTES 16 SECONDS WEST ALONG SAID LINE, 799.66 FEET THENCE SOUTH 87 DEGREES 55 MINUTES 16 SECONDS WEST ALONG SAID LINE, 799.66 FEET THENCE NORTH 87 DEGREES 55 MINUTES 16 SECONDS WEST ALONG SAID LINE, 799.66 FEET THENCE NORTH 87 DEGREES 55 MINUTES 16 SECONDS WEST ALONG SAID LINE, 799.66 FEET THENCE NORTH 87 DEGREES 55 MINUTES 16 SECONDS WEST ALONG SAID LINE, 799.66 FEET THENCE NORTH 87 DEGREES 55 MINUTES 16 SECONDS WEST ALONG SAID LINE, 799.66 FEET THENCE NORTH 87 DEGREES 55 MINUTES 16 SECONDS WEST ALONG SAID LINE, 799.66 FEET THENCE NORTH 87 DEGREES 55 MINUTES 16 SECONDS WEST ALONG SAID LINE, 799.66 FEET THENCE NORTH 87 DEGREES 55 MINUTES 16 SECONDS WEST ALONG SAID LINE, 799.66 FEET THENCE NORTH 87 DEGREES 55 MINUTES 16 SECONDS WEST ALONG SAID LINE, 799.66 FEET THENCE NORTH 87 DEGREES 55 MINUTES 16 SECONDS WEST ALONG SAID LINE, 799.66 FEET THENCE NORTH 87 DEGREES 55 MINUTES 16 SECONDS WEST ALONG SAID LINE, 799.66 FEET THENCE NORTH 87 DEGR

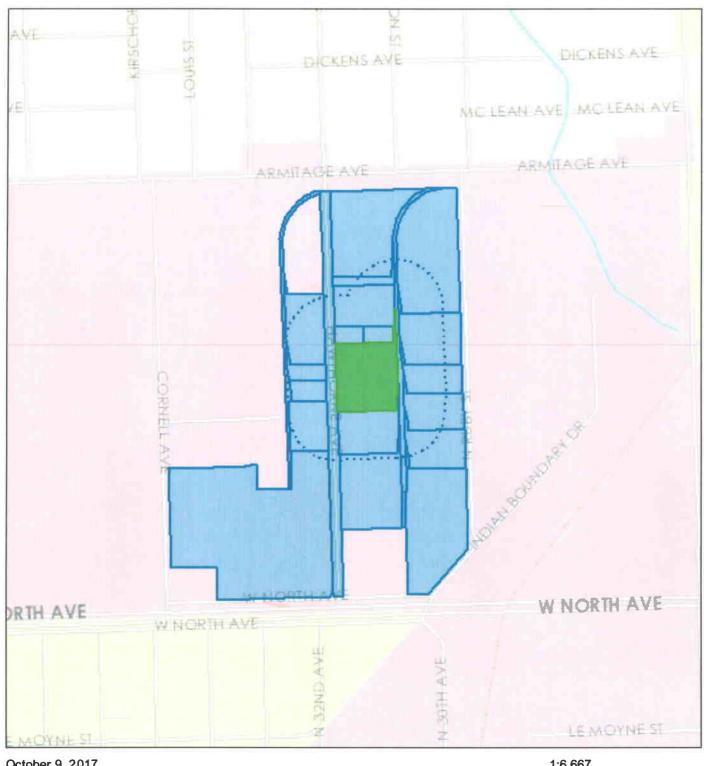
SUBJECT TO INUNDATION BY THE FEDERAL EMERGENCY NTIES, ILLINOIS (COMMUNITY

RTHER CERTIFY THAT THE ABOVE DESCRIBED / 1% ANNUAL CHANCE FLOOD (ZONE AE) AGEMENT AGENCY'S FLOOD INSURANCE RATE EL NO. 17031C0386 J) EFFECTIVE DATE AUGUST AREA IS IN AN AREA
AS DEFINED BY 1
E MAP OF COOK COU

FINAL PLAT 9 SUBDIVISION

ATTACHMENT 3

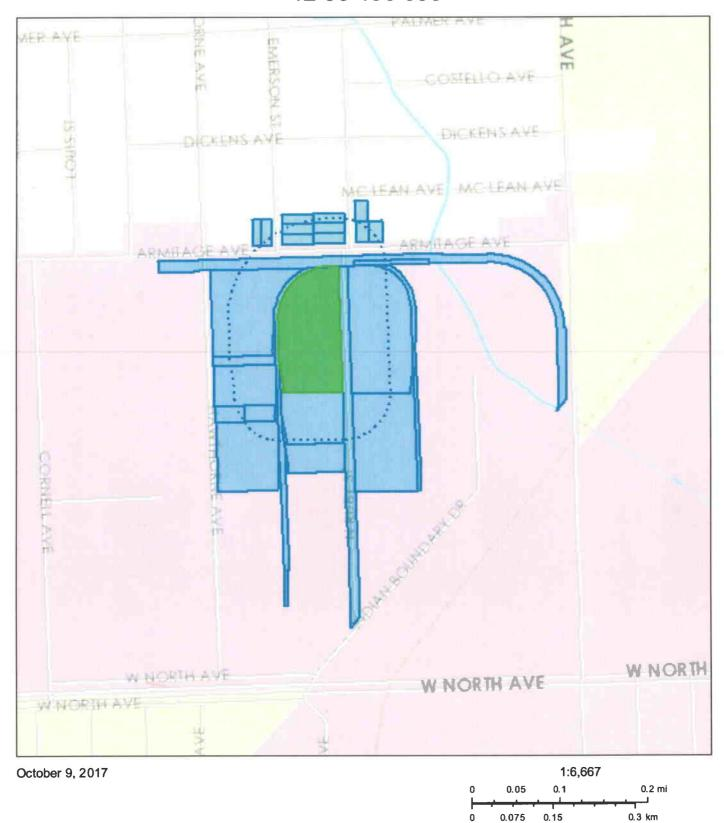
List of Property Owners Within 250' of the Site

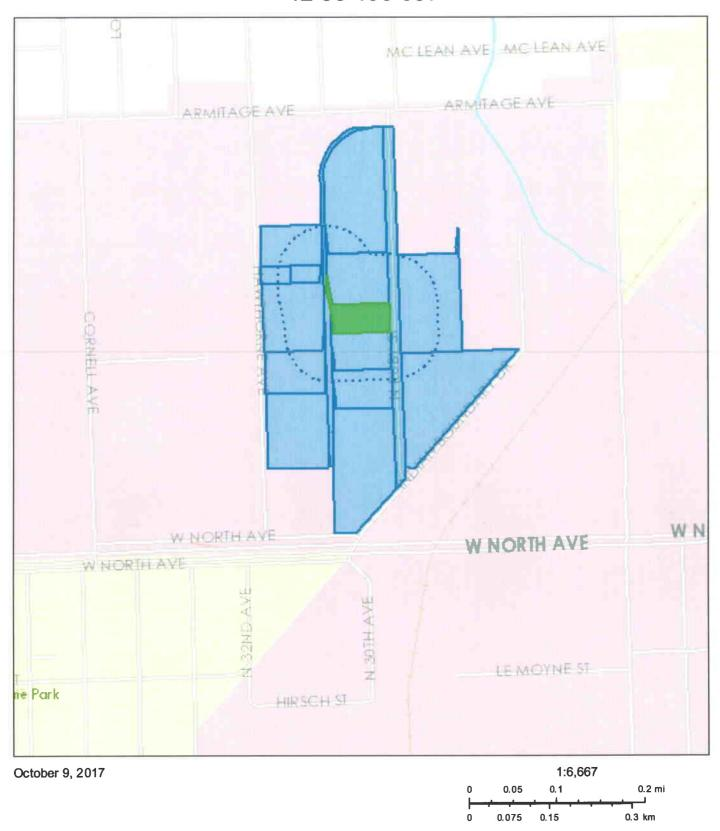


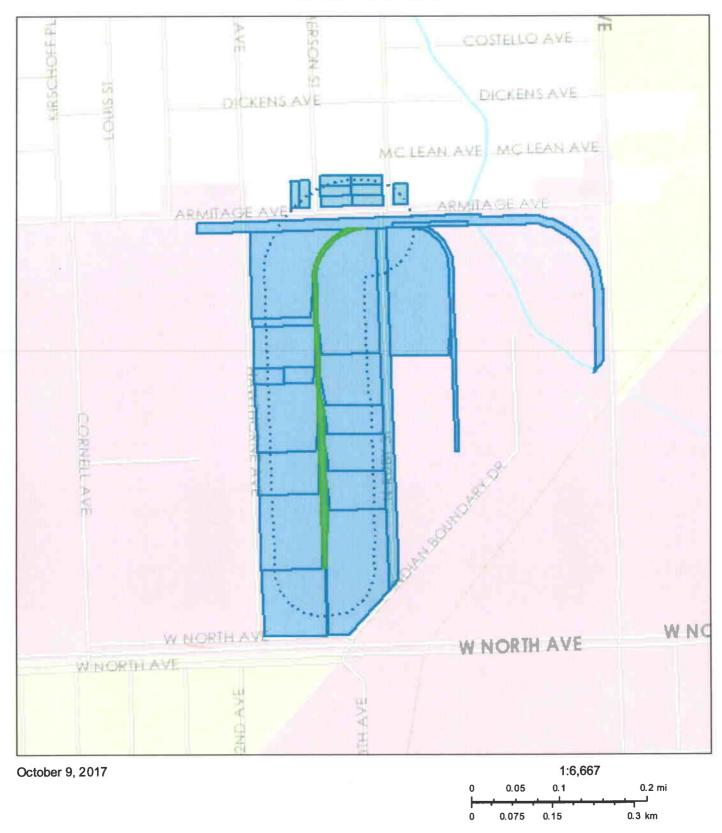
October 9, 2017

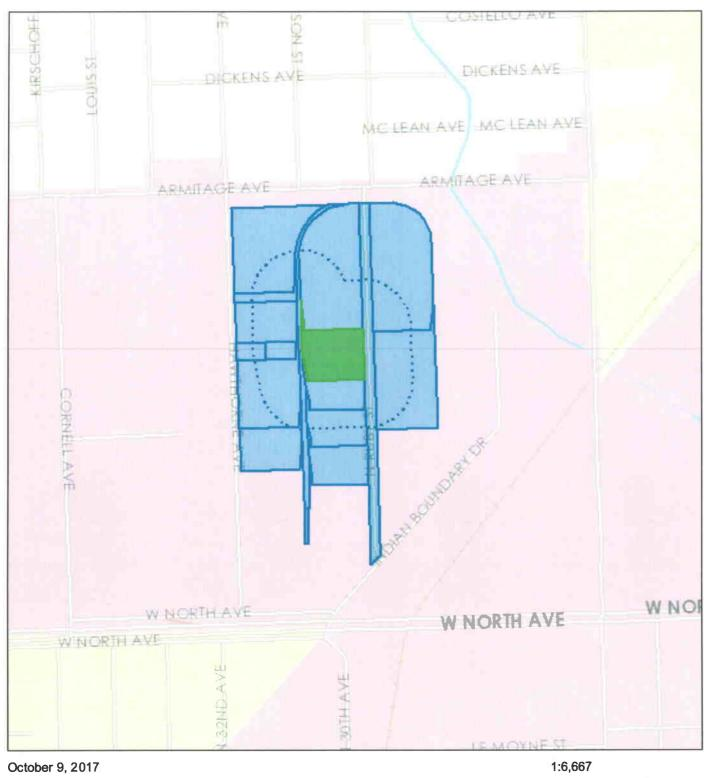
1:6,667

0 0.05 0.1 0.2 mi





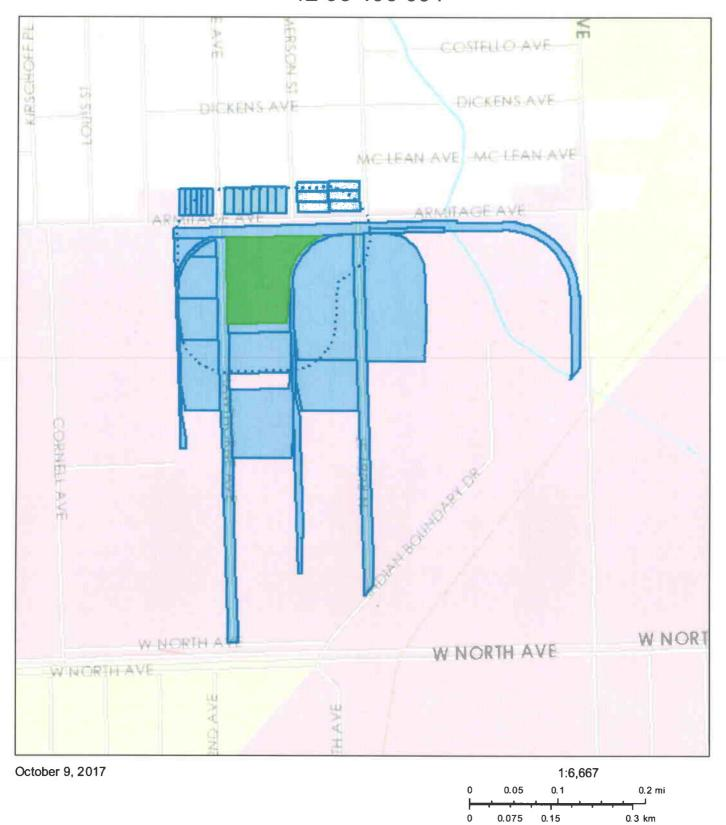




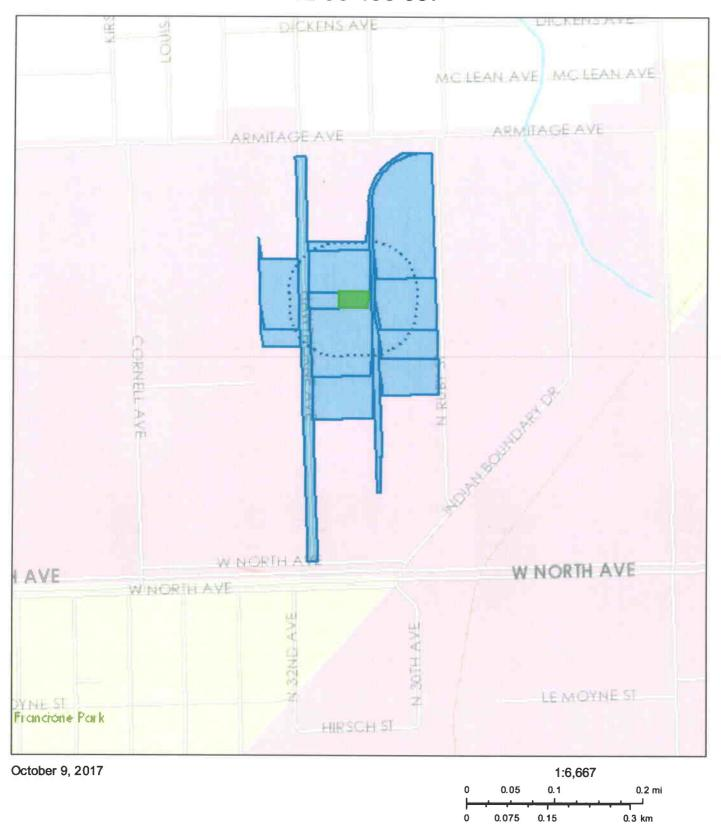
October 9, 2017

1:6,667

0 0.05 0.1 0.2 mi



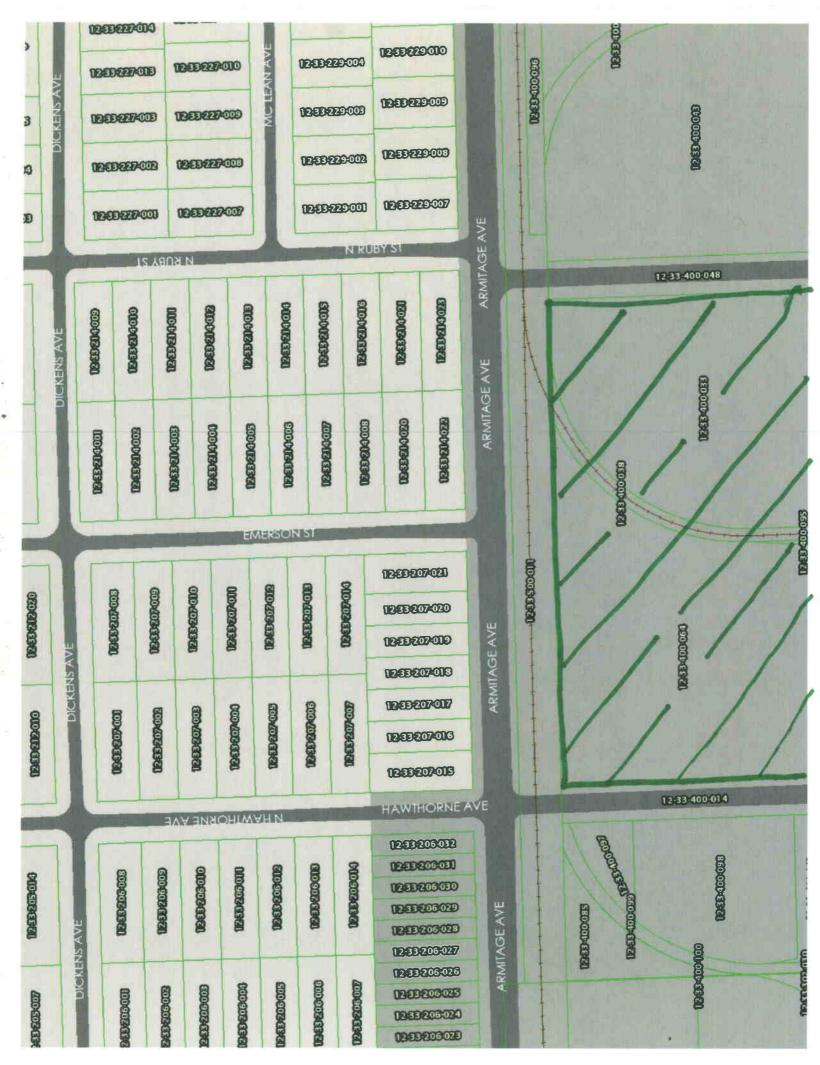


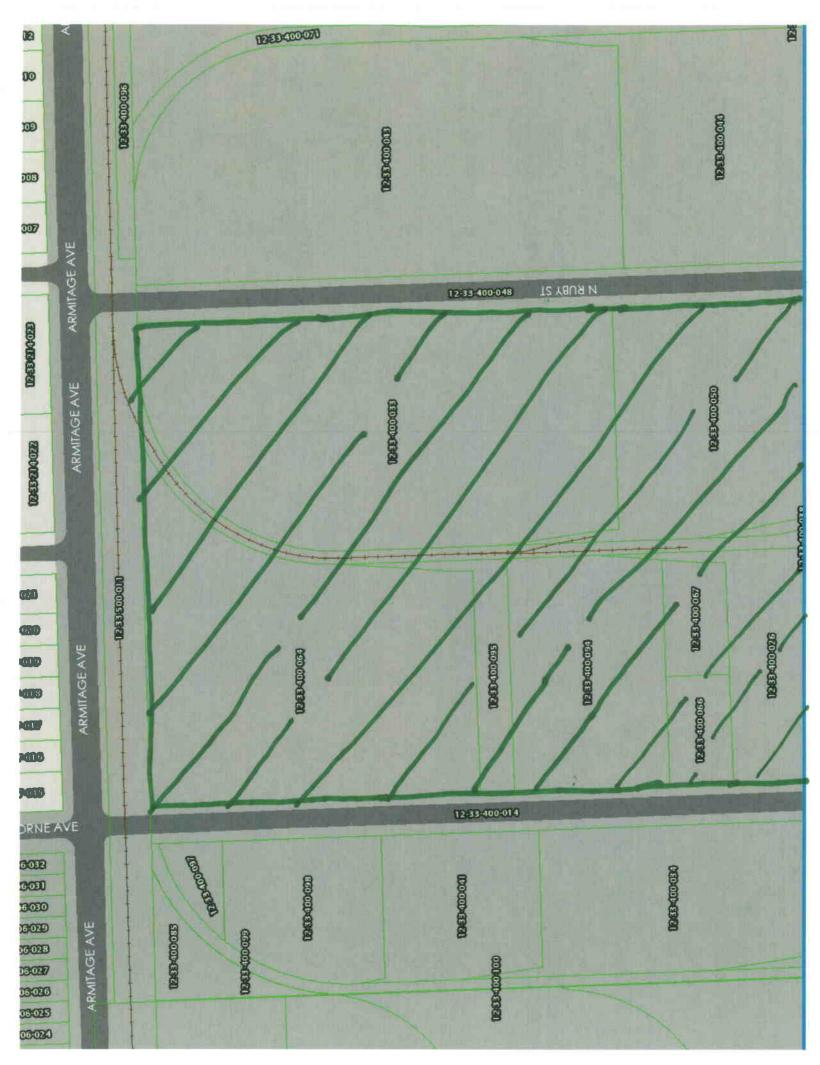


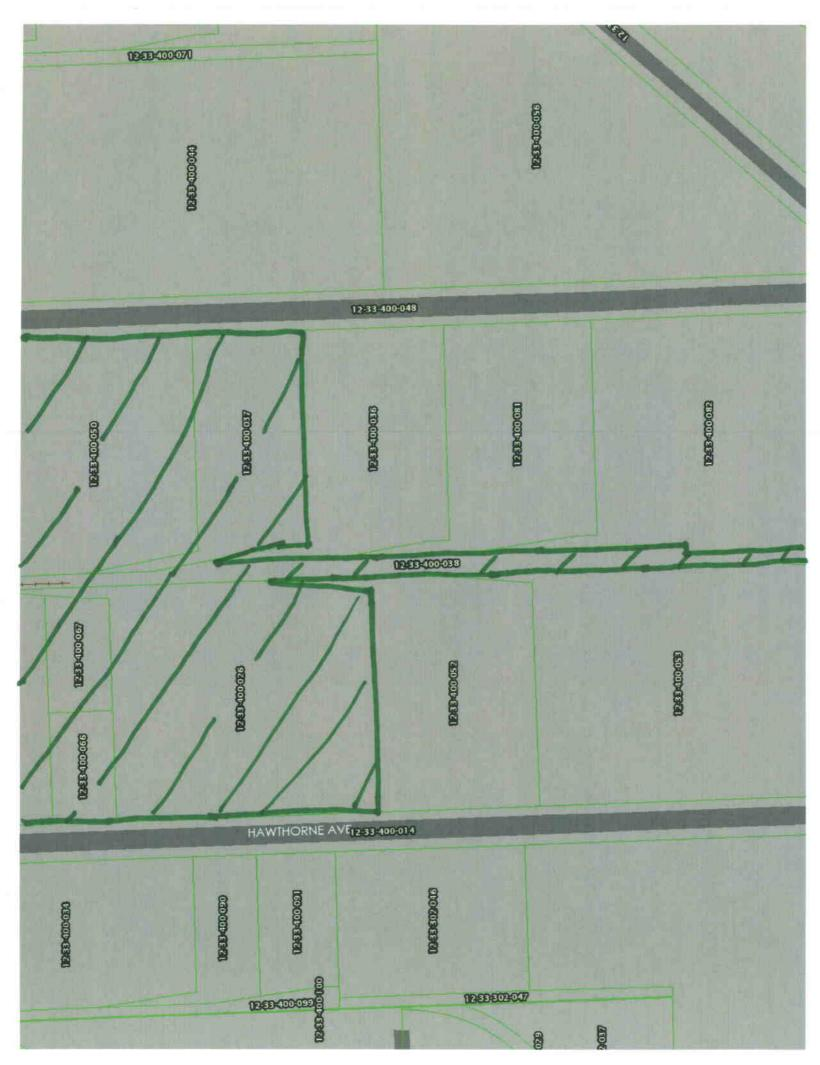


1:5,667 0 0.05 0.1 0.2 mi











Parcel PIN 12-33-206-027-0000 12-33-206-028-0000 12-33-206-030-0000 12-33-206-031-0000 12-33-206-032-0000 12-33-207-016-0000 12-33-207-016-0000 12-33-207-018-0000 12-33-207-019-0000		Mailing Address II Mailing Name BERNARDO SANCHEZ GUSTAVO & H LOPEZ WILLIAM OLAND MR & MRS G CHAVEZ MARIA & A MARTINEZ MARK H GARCIA GLORIA PATRICIA PEREZ LILIANA REYES CRISTIAN E ALBA WILLIAM J WOLTER GALDINA SANTIAGO YESENIA SOTO TAXPAYER OF ELIANA LIMON	Mailing Address Info. Per Cook County Property Tax Portal Mailing Address Mailing C ANCHEZ 9643 W FULLERTON MELROS LOPEZ 3209 W ARMITAGE MELROS ND 3207 ARMITAGE AV MELROS RTINEZ 3203 ARMITAGE AVE MELROS RIA 3201 ARMITAGE AVE MELROS Icla PEREZ 9936 W ARMITAGE AVE MELROS BA 9932 ARMITAGE AVE MELROS BA 9932 ARMITAGE AVE MELROS	Mailing City MELROSE PARK MELROSE PARK MELROSE PARK MELROSE PARK	Mailing State	Mailing Zip 60164
Parcel PIN 12-33-206-027-0000 12-33-206-028-0000 12-33-206-030-0000 12-33-206-031-0000 12-33-206-031-0000 12-33-207-015-0000 12-33-207-017-0000 12-33-207-019-0000 12-33-207-019-0000		Mailing Name BERNARDO SANCHEZ GUSTAVO & H LOPEZ WILLIAM OLAND MR & MRS G CHAVEZ MARIA & A MARTINEZ MARK H GARCIA GLORIA PATRICIA PEREZ LILIANA REYES CRISTIAN E ALBA WILLIAM J WOLTER GALDINA SANTIAGO YESENIA SOTO TAXPAYER OF ELIANA LIMON	Mailing Address 9643 W FULLERTON 3209 W ARMITAGE 3207 ARMITAGE 3205 ARMITAGE AVE 3205 ARMITAGE AVE 9936 W ARMITAGE AVE 9932 ARMITAGE AVE	Mailing City MELROSE PARK MELROSE PARK MELROSE PARK MELROSE PARK	Mailing State	pro-
12-33-206-027-0000 12-33-206-028-0000 12-33-206-029-0000 12-33-206-031-0000 12-33-206-032-0000 12-33-207-015-0000 12-33-207-017-0000 12-33-207-019-0000 12-33-207-019-0000		BERNARDO SANCHEZ GUSTAVO & H LOPEZ WILLIAM OLAND MR & MRS G CHAVEZ MARIA & A MARTINEZ MARK H GARCIA GLORIA PATRICIA PEREZ LILIANA REYES CRISTIAN E ALBA WILLIAM J WOLTER GALDINA SANTIAGO YESENIA SOTO TAXPAYER OF ELIANA LIMON	9643 W FULLERTON 3209 W ARMITAGE 3207 ARMITAGE AV 3205 ARMITAGE AVE 3201 ARMITAGE AVE 9936 W ARMITAGE AVE 9932 ARMITAGE AVE	MELROSE PARK MELROSE PARK MELROSE PARK MELROSE PARK	= =	60164
12-33-206-028-0000 12-33-206-029-0000 12-33-206-030-0000 12-33-206-031-0000 12-33-207-015-0000 12-33-207-017-0000 12-33-207-018-0000 12-33-207-019-0000		GUSTAVO & H LOPEZ WILLIAM OLAND MR & MRS G CHAVEZ MARIA & A MARTINEZ MARK H GARCIA GLORIA PATRICIA PEREZ LILIANA REYES CRISTIAN E ALBA WILLIAM J WOLTER GALDINA SANTIAGO YESENIA SOTO TAXPAYER OF ELIANA LIMON	3209 W ARMITAGE 3207 ARMITAGE 3205 ARMITAGE AV 3203 ARMITAGE AVE 3201 ARMITAGE AVE 9936 W ARMITAGE AVE	MELROSE PARK MELROSE PARK MELROSE PARK		
12-33-206-029-0000 12-33-206-030-0000 12-33-206-031-0000 12-33-207-015-0000 12-33-207-016-0000 12-33-207-018-0000 12-33-207-019-0000		WILLIAM OLAND MR & MRS G CHAVEZ MARIA & A MARTINEZ MARK H GARCIA GLORIA PATRICIA PEREZ LILIANA REYES CRISTIAN E ALBA WILLIAM J WOLTER GALDINA SANTIAGO YESENIA SOTO TAXPAYER OF ELIANA LIMON	3207 ARMITAGE 3205 ARMITAGE AV 3203 ARMITAGE AVE 3201 ARMITAGE AVE 9936 W ARMITAGE AVE 9932 ARMITAGE AVE	MELROSE PARK MELROSE PARK	!	60160
12-33-206-030-0000 12-33-206-031-0000 12-33-207-015-0000 12-33-207-016-0000 12-33-207-017-0000 12-33-207-018-0000 12-33-207-019-0000		MR & MRS G CHAVEZ MARIA & A MARTINEZ MARK H GARCIA GLORIA PATRICIA PEREZ LILIANA REYES CRISTIAN E ALBA WILLIAM J WOLTER GALDINA SANTIAGO YESENIA SOTO TAXPAYER OF ELIANA LIMON	3205 ARMITAGE AV 3203 ARMITAGE AVE 3201 ARMITAGE AVE 9936 W ARMITAGE AVE 9932 ARMITAGE AVE	MELROSE PARK		60160
12-33-206-031-0000 12-33-206-032-0000 12-33-207-015-0000 12-33-207-017-0000 12-33-207-018-0000 12-33-207-019-0000		MARIA & A MARTINEZ MARK H GARCIA GLORIA PATRICIA PEREZ LILIANA REYES CRISTIAN E ALBA WILLIAM J WOLTER GALDINA SANTIAGO YESENIA SOTO TAXPAYER OF ELIANA LIMON	3203 ARMITAGE AVE 3201 ARMITAGE AVE 9936 W ARMITAGE AVE 9932 ARMITAGE AVE		-	60160
12-33-206-032-0000 12-33-207-015-0000 12-33-207-017-0000 12-33-207-018-0000 12-33-207-019-0000		MARK H GARCIA GLORIA PATRICIA PEREZ LILIANA REYES CRISTIAN E ALBA WILLIAM J WOLTER GALDINA SANTIAGO YESENIA SOTO TAXPAYER OF ELIANA LIMON	3201 ARMITAGE AVE 9936 W ARMITAGE AVE 9932 ARMITAGE AVE	MELROSE PARK	7	60160
12-33-207-015-0000 12-33-207-016-0000 12-33-207-017-0000 12-33-207-019-0000 12-33-207-019-0000		GLORIA PATRICIA PEREZ LILIANA REYES CRISTIAN E ALBA WILLIAM J WOLTER GALDINA SANTIAGO YESENIA SOTO TAXPAYER OF ELIANA LIMON	9936 W ARMITAGE AVE 9932 ARMITAGE AVE	MELROSE PARK	=	60160
12-33-207-016-0000 12-33-207-017-0000 12-33-207-018-0000 12-33-207-019-0000		LILIANA REYES CRISTIAN E ALBA WILLIAM J WOLTER GALDINA SANTIAGO YESENIA SOTO TAXPAYER OF ELIANA LIMON	9932 ARMITAGE AVE	MELROSE PARK	=	60164
12-33-207-017-0000 12-33-207-018-0000 12-33-207-019-0000		CRISTIAN E ALBA WILLIAM J WOLTER GALDINA SANTIAGO YESENIA SOTO TAXPAYER OF ELIANA LIMON	TATA TO ATIMO A SCOOL	MELROSE PARK	-1	60164
12-33-207-018-0000 12-33-207-019-0000		WILLIAM J WOLTER GALDINA SANTIAGO YESENIA SOTO TAXPAYER OF ELIANA LIMON	SSCO ARIMITAGE AVE	MELROSE PARK	=	60164
12-33-207-019-0000		GALDINA SANTIAGO YESENIA SOTO TAXPAYER OF ELIANA LIMON	9920 N ARMITAGE AV	MELROSE PARK	-	60164
12 22 207 020 0000		YESENIA SOTO TAXPAYER OF ELIANA LIMON	9914 W ARMITAGE	MELROSE PARK	П	60164
12-33-507-050-0000		TAXPAYER OF ELIANA LIMON	9908 W ARMITAGE AVE	MELROSE PARK	11	60164
12-33-207-021-0000		ELIANA LIMON	9902 ARMITAGE AVE	MELROSE PARK	=	60164
12-33-214-008-0000			22 WESTWARD	NORTHLAKE*	=	*0000-00000
12-33-214-016-0000		SALLY F HETTINGER	2022 N RUBY STREET	MELROSE PARK	=	60164
12-33-214-020-0000	N AVE	DARREL G CULBERTSON	2009 EMERSON	MELROSE PARK	=	60164
12-33-214-021-0000	2014 RUBY ST	BARRY LEDERER	2014 RUBY ST	MELROSE PARK	=	60164
12-33-214-022-0000	2003 EMERSON AVE	ALFONSO RAMIEREZ	2003 EMERSON ST	MELROSE PARK	=	60164
12-33-214-023-0000	2008 RUBY ST	EUGENE JOHNSON	2008 N RUBY ST	MELROSE PARK	11	60160
12-33-229-001-0000	2023 RUBY ST	JOHN LONGO	2023 RUBY	MELROSE PARK	=	60164
12-33-229-007-0000	2003 RUBY ST	CASTOLINA ROSALES	2003 RUBY ST	MELROSE PARK	11	60164
12-33-229-008-0000	9746 ARMITAGE AVE	RICARDO GONZALEZ	9746 W ARMITAGE	MELROSE PARK	П	60164
12-33-302-043-0000	3215 W NORTH AVE	MENARDS	4777 MENARD DRIVE	EAU CLAIRE	Wi	54703
12-33-302-046-0000	1980 N HAWTHORNE AVE	JOSEPH S. YARIO	1980 HAWTHORNE AVE	MELROSE PARK	II.	60160
12-33-302-047-0000	1980 N HAWTHORNE AVE	JOSEPH S. YARIO	1980 HAWTHORNE AVE	MELROSE PARK	Н	60160
12-33-400-014-0000	0 N HAWTHORNE AVE			PUBLIC ROADWAY		
12-33-400-028-0000	3141 NORTH AVE	KERRY INC	3400 MILLINGTON RD	BELOIT	IM	53511
12-33-400-034-0000	2040 N HAWTHORNE AVE	JLGL PROPERTIES LLC	205 PINE POINT DR	HIGHLAND PRK	1	60035
12-33-400-036-0000	2000 RUBY ST	2000 RUBY LLC	2000 RUBY AVENUE	MELROSE PARK	=	60160
12-33-400-041-0000	2050 N HAWTHORNE AVE	BIG 85 LLC	2050 N HAWTHRONE AVE	MELROSE PARK	11	60160
12-33-400-043-0000	2055 RUBY ST	TEMP EQUIPT	17725 VOLBRECHT ROAD	LANSING	11	60438
12-33-400-044-0000	1999 RUBY ST	1999 RUBY ST LLC	17725 VOLBRECHT ROAD	LANSING	II.	60438
12-33-400-048-0000	2026 RUBY ST			PUBLIC ROADWAY		
12-33-400-052-0000	1975 N HAWTHORNE AVE	KRAFT CHEMICAL CO	1975 N HAWTHORNE	MELROSE PARK	II.	60160
12-33-400-053-0000	1941 N HAWTHORNE AVE	KERRY INC	3400 MILLINGTON RD	BELOIT	IM	53511

P	roperties Located within .048m	Properties Located within .048mi of 12-33-400-026,033,037,038,050,064,066,067,094,095 per CookViewer, Cook County Maps	50,064,066,067,094,095 per (CookViewer, Cook Co	unty Maps	
		Mailing Address Inf	Mailing Address Info. Per Cook County Property Tax Portal	Tax Portal		
Parcel PIN	Property Address	Mailing Name	Mailing Address	Mailing City	Mailing State	Mailing Zip
12-33-400-056-0000	1975 RUBY ST	BODYCOTE THERMAL PROC	12700 PARK CENTRAL 700	DALLAS	X	75251
12-33-400-069-0000	3141 NORTH AVE	KERRY INC	3400 MILLINGTON RD	BELOIT	×	53511
12-33-400-071-0000	2040 INDIAN BOUNDRY DR	TEMP EQUIPT	17725 VOLBRECHT ROAD	LANSING	<u>_</u>	60438
12-33-400-081-0000	1950 RUBY ST	CENTERPOINT PROPERTIES	1808 SWIFT DR	OAK BROOK	<u></u>	60523
12-33-400-082-0000	1950 W NORTH AVE	CENTERPOINT PROPERTIES	1808 SWIFT DR	OAK BROOK	=	60523
12-33-400-085-0000	2085 CORNELL AVE	CORNELL AVE BLDG CORP	2085 N CORNELL	MELROSE PARK	<u></u>	60160
12-33-400-090-0000	2006 N HAWTHORNE AVE	2000 HAWTHRONE LLC	1441 KATHRYN LANE	LAKE FORREST	=	60045
12-33-400-091-0000	2000 N HAWTHORNE AVE	2000 HAWTHRONE LLC	1441 KATHRYN LANE	LAKE FORREST	=	60045
12-33-400-096-0000	0 RUBY ST	TEMP EQUIPT	17725 VOLBRECHT ROAD	LANSING	=	60438
12-33-400-097-0000	2090 N HAWTHORNE AVE	CROWN CASTLE GT CORP	4017 WASHINGTON RD	MCMURRAY	PA	15317
12-33-400-098-0000	2080 N HAWTHORNE AVE	JG HESSCO LLC	981 STONEFIELD CIR	INVERNESS	يـ	60067
12-33-400-099-0000	2040 N HAWTHORNE AVE	DUANE COOK	4N194 HAWTHORNE	BENSENVILLE	=	60106
12-33-500-011-0000	0 N HAWTHORNE AVE			PUBLIC ROADWAY		

* FROM COOK COUNTY TREASURERS OFFICE

ATTACHMENT 4

Notice of Petition
To Be Mailed By Co-Permittee
To Property Owners Located Within
250' Of The Site

NOTICE OF PETITION

Dear Property Owner;

Fresenius Kabi, located at 2020 Ruby Street in the Village of Melrose Park, is proposing an expansion of its production facility, which is located partially within the Silver Creek Floodplain. Pursuant to MWRDGC WMO section 1102.2 (notification of Property Owners located within 250 feet of the Development), Fresenius Kabi is providing Notice of their Petition for Variance to WMO section 602.17:

"If a LOMR is required by FEMA, no building construction shall take place until the approved LOMR is issued by FEMA"

Approval of this Variance would allow building construction to proceed prior to approval of the final FEMA Letter of Map Revision based on Fill (LOMR-F). This Variance request is in compliance with FEMA NFIP requirements for construction within a flood protection area. It should also be noted that an approved Conditional Letter of Map Revision based on Fill (CLOMR-F) for this work was obtained from FEMA on June 02, 2017.

Copies of the full Petition of Variance may be obtained by contacting Fresenius Kabi's representative, Eriksson Engineering Associates via phone at 847-223-4804.

Upon request, any and all documents concerning this petition for variance will be made available for inspection at the Development location noted above.

Any person may submit written comments regarding this Petition for Variance to the Clerk of the MWRDGC within twenty-one (21) calendar days of this publication. Comments should be sent to:

Metropolitan Water Reclamation District of Greater Chicago Clerk of the District 100 East Erie Street Chicago IL 60611

ATTACHMENT 5

Notice of Petition
To Be Placed By Co-Permittee
In A Cook County Newspaper
With A General Circulation In The
Vicinity Of The Site

NOTICE OF PETITION

Fresenius Kabi, located at 2020 Ruby Street in the Village of Melrose Park, is proposing the expansion of its production facility, located partially within the Silver Creek floodplain. Pursuant to MWRDGC WMO section 1102.1 for Variance Petitions, Fresenius Kabi is providing Notice of their Petition for Variance to WMO section 602.17, which restricts building construction within a floodplain until approval of a LOMR by FEMA. In compliance with FEMA NFIP requirements, this Variance would allow Building Construction to begin prior to approval of the FEMA LOMR-F.

Copies of the full Petition may be obtained by contacting Fresenius Kabi's representative: Eriksson Engineering Associates via phone at 847-223-4802. Upon request, any and all documents concerning this petition for variance will be made available for inspection at the Development location noted above.

Any person may submit written comments regarding this Petition for Variance to the Clerk of the MWRDGC within twenty-one (21) calendar days of this publication. Comments should be sent to:

Metropolitan Water Reclamation District of Greater Chicago Clerk of the District 100 East Erie Street Chicago IL 60611

ATTACHMENT 6

Copy of FEMA CLOMR-F Approval



Federal Emergency Management Agency

Washington, D.C. 20472

June 02, 2017

THE HONORABLE RONALD M. SERPICO MAYOR, VILLAGE OF MELROSE PARK **1000 N. 25TH AVENUE** MELROSE PARK, IL 60160

CASE NO.: 17-05-3401C

COMMUNITY: VILLAGE OF MELROSE PARK, COOK

COUNTY, ILLINOIS

COMMUNITY NO.:

170125

DEAR MR. SERPICO:

This is in reference to a request that the Federal Emergency Management Agency (FEMA) determine if the property described in the enclosed document is located within an identified Special Flood Hazard Area, the area that would be inundated by the flood having a 1-percent chance of being equaled or exceeded in any given year (base flood), on the effective National Flood Insurance Program (NFIP) map. Using the information submitted and the effective NFIP map, our determination is shown on the attached Conditional Letter of Map Revision based on Fill (CLOMR-F) Comment Document. This comment document provides additional information regarding the effective NFIP map, the legal description of the property and our comments regarding this proposed project.

Additional documents are enclosed which provide information regarding the subject property and CLOMR-Fs. Please see the List of Enclosures below to determine which documents are enclosed. Other attachments specific this request may included referenced Determination/Comment document. If you have any questions about this letter or any of the enclosures, please contact the FEMA Map Information eXchange (FMIX) toll free at (877) 336-2627 (877-FEMA MAP) or by letter addressed to the Federal Emergency Management Agency, Engineering Library, 3601 Eisenhower Ave Ste 500, Alexandria, VA 22304-6426.

Sincerely,

Luis V. Rodriguez, P.E., Director

Engineering and Modeling Division

Federal Insurance and Mitigation Administration

LIST OF ENCLOSURES:

CLOMR-F COMMENT DOCUMENT

cc: Mr. George Dreger

Date: June 02, 2017

Case No.: 17-05-3401C

CLOMR-F



Federal Emergency Management Agency

Washington, D.C. 20472

CONDITIONAL LETTER OF MAP REVISION BASED ON FILL COMMENT DOCUMENT

сомми	NITY AND MAP PANEL INFORMATION	LEGAL PROPERTY DESCRIPTION
COMMUNITY	VILLAGE OF MELROSE PARK, COOK COUNTY, ILLINOIS	A portion of Section 33, Township 40 North, Range 12 East, Third Principal Meridian, as described in the Special Warranty Deeds recorded as Document Nos. 1216610036, 1401435007, 1401435008 and 1622455020; and in the Quitclaim Deed recorded as Document No. 1511701013, all in the Office of the Recorder of Deeds, Cook County, Illinois
	COMMUNITY NO.: 170125	County, minors
AFFECTED MAP PANEL	NUMBER: 17031C0386J	
	DATE: 8/19/2008	
FLOODING SOURCE: SILVER CREEK		APPROXIMATE LATITUDE & LONGITUDE OF PROPERTY:41.912254, -87.870331 SOURCE OF LAT & LONG: LOMA LOGIC DATUM: NAD 83

COMMENT TABLE REGARDING THE PROPOSED PROPERTY (PLEASE NOTE THAT THIS IS NOT A FINAL DETERMINATION. A FINAL DETERMINATION WILL BE

MADE UPON RECEIPT OF AS-BUILT INFORMATION REGARDING THIS PROPERTY.)

	,	T						
LOT	BLOCK/ SECTION	SUBDIVISION	STREET	OUTCOME WHAT WOULD BE REMOVED FROM THE SFHA	FLOOD ZONE	1% ANNUAL CHANCE FLOOD ELEVATION (NAVD 88)	LOWEST ADJACENT GRADE ELEVATION (NAVD 88)	LOWEST LOT ELEVATION (NAVD 88)
		•••	2020 North Ruby Street	Structure	X (shaded)	634.5 feet	635.2 feet	

Special Flood Hazard Area (SFHA) - The SFHA is an area that would be inundated by the flood having a 1-percent chance of being equaled or exceeded in any given year (base flood).

ADDITIONAL CONSIDERATIONS (Please refer to the appropriate section on Attachment 1 for the additional considerations listed below.)

PORTIONS REMAIN IN THE SFHA CONDITIONAL LOMR-F DETERMINATION

STUDY UNDERWAY

This document provides the Federal Emergency Management Agency's comment regarding a request for a Conditional Letter of Map Revision based on Fill for the property described above. Using the information submitted and the effective National Flood Insurance Program (NFIP) map, we have determined that the proposed structure(s) on the property(ies) would not be located in the SFHA, an area inundated by the flood having a 1-percent chance of being equaled or exceeded in any given year (base flood) if built as proposed. Our final determination will be made upon receipt of a copy of this document, as-built elevations, and a completed Community Acknowledgement form. Proper completion of this form certifies the subject property is reasonably safe from flooding in accordance with Part 65.5(a)(4) of our regulations. Further guidance on determining if the subject property is reasonably safe from flooding may be found in FEMA Technical Bulletin 10-01. A copy of this bulletin can be obtained by calling the FEMA Map Assistance Center toll free at (877) 336-2627 (877-FEMA MAP) or from our web site at http://www.fema.gov/mit/tb1001.pdf. This document is not a final determination; it only provides our comment on the proposed project in relation to the SFHA shown on the effective NFIP map.

This comment document is based on the flood data presently available. The enclosed documents provide additional information regarding this request. If you have any questions about this document, please contact the FEMA Map Information eXchange (FMIX) toll free at (877) 336-2627 (877-FEMA MAP) or by letter addressed to the Federal Emergency Management Agency, Engineering Library, 3601 Eisenhower Ave Ste 500, Alexandria, VA 22304-6426.

Luis V. Rodriguez, P.E., Director

Engineering and Modeling Division

Federal Insurance and Mitigation Administration



Federal Emergency Management Agency

Washington, D.C. 20472

CONDITIONAL LETTER OF MAP REVISION BASED ON FILL COMMENT DOCUMENT

ATTACHMENT 1 (ADDITIONAL CONSIDERATIONS)

PORTIONS OF THE PROPERTY REMAIN IN THE SFHA (This Additional Consideration applies to the preceding 1 Property.)

Portions of this property, but not the subject of the Determination/Comment document, may remain in the Special Flood Hazard Area. Therefore, any future construction or substantial improvement on the property remains subject to Federal, State/Commonwealth, and local regulations for floodplain management.

CONDITIONAL LOMR-F DETERMINATION (This Additional Consideration applies to the preceding 1 Property.)

Comments regarding this conditional request are based on the flood data presently available. Our final determination will be made upon receipt of this Comment Document, certified as-built elevations and/or certified as-built survey. Since this request is for a Conditional Letter of Map Revision based on Fill, we will also require the applicable processing fee, and the "Community Acknowledgement" form. Please note that additional items may be required before a final as-built determination is issued.

This letter does not relieve Federal agencies of the need to comply with Executive Order 11988 on Floodplain Management in carrying out their responsibilities and providing Federally undertaken, financed, or assisted construction and improvements, or in their regulating or licensing activities.

STUDY UNDERWAY (This Additional Consideration applies to all properties in the CLOMR-F COMMENT DOCUMENT)

This determination is based on the flood data presently available. However, the Federal Emergency Management Agency is currently revising the National Flood Insurance Program (NFIP) map for the community. New flood data could be generated that may affect this property. When the new NFIP map is issued it will supersede this determination. The Federal requirement for the purchase of flood insurance will then be based on the newly revised NFIP map.

This attachment provides additional information regarding this request. If you have any questions about this attachment, please contact the FEMA Map Information eXchange (FMIX) toll free at (877) 336-2627 (877-FEMA MAP) or by letter addressed to the Federal Emergency Management Agency, Engineering Library, 3601 Eisenhower Ave Ste 500, Alexandria, VA 22304-6426.

Luis V. Rodriguez, P.E., Director Engineering and Modeling Division

A THE STATE OF THE

Federal Insurance and Mitigation Administration