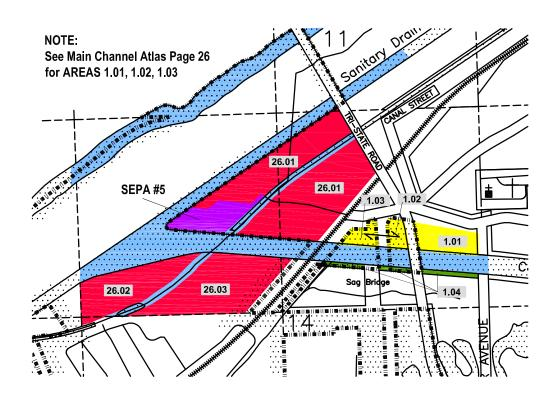

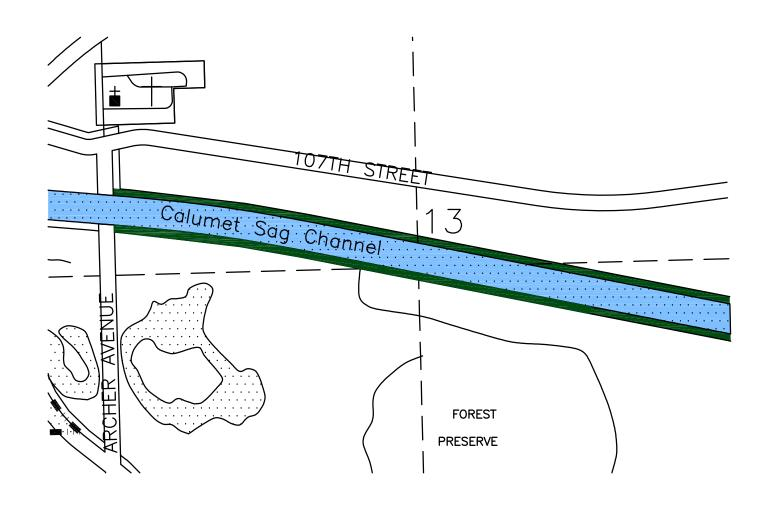



Permittee or	Lease/	Acres		River Edge Renaissence
Lessee	Perm.#	Leased	Terms of Lease	Parcel Number
Full Circle Shipyard	NL-073	45.00		-
IMTT	NL-138	10.00	*	-
IMTT	NL-137	21.00	*	-
Vacant	-	16.90	-	-
Vacant	-	1.86	-	-
Vacant	-	1.87	•	-
Cook County FPD	NL-279	42.42**	04-01-06 to 03-31-2045	
* See Main Channel Atlas Sheet	No. 26			
** In cludes Pages 2 through 6				
	Lessee Full Circle Shipyard MTT Warant Vacant Vacant Cook County FPD * See M ain Channel Atlas Sheet	Lessee	Lessee	Lessee



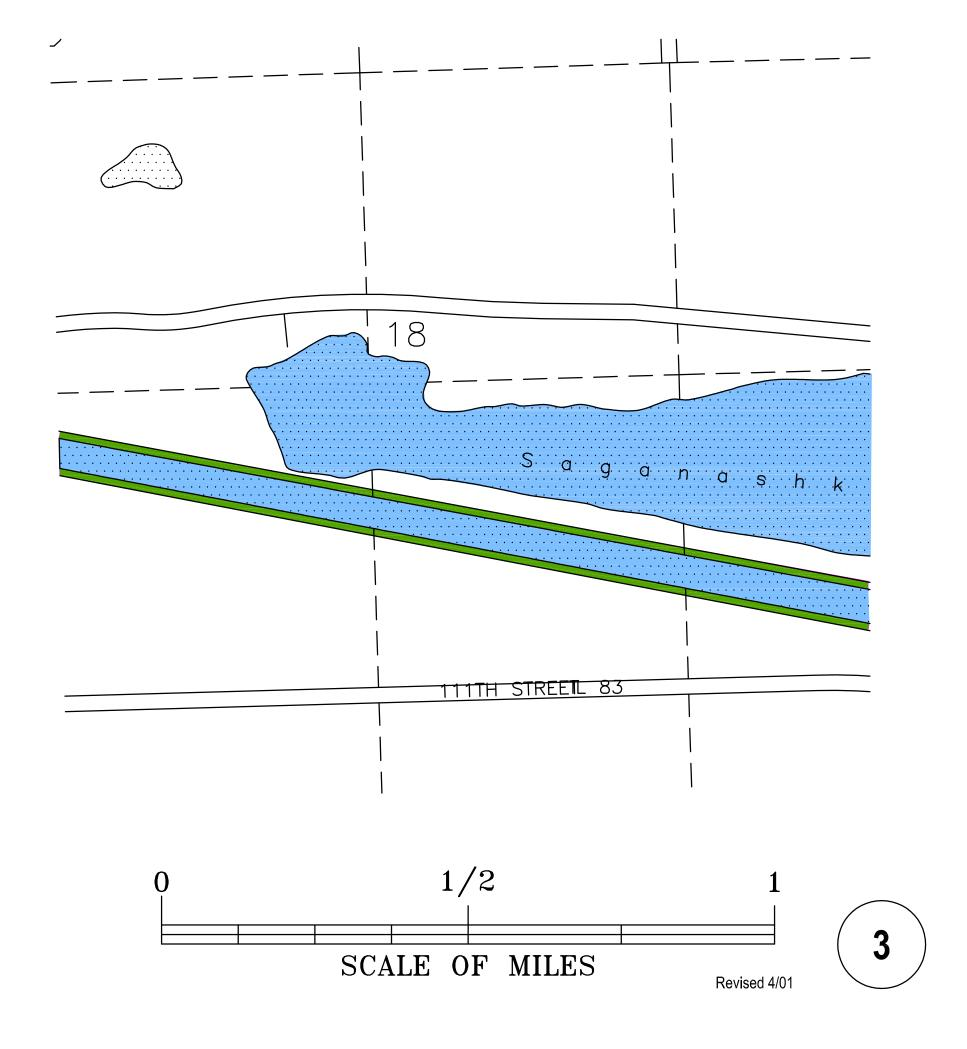




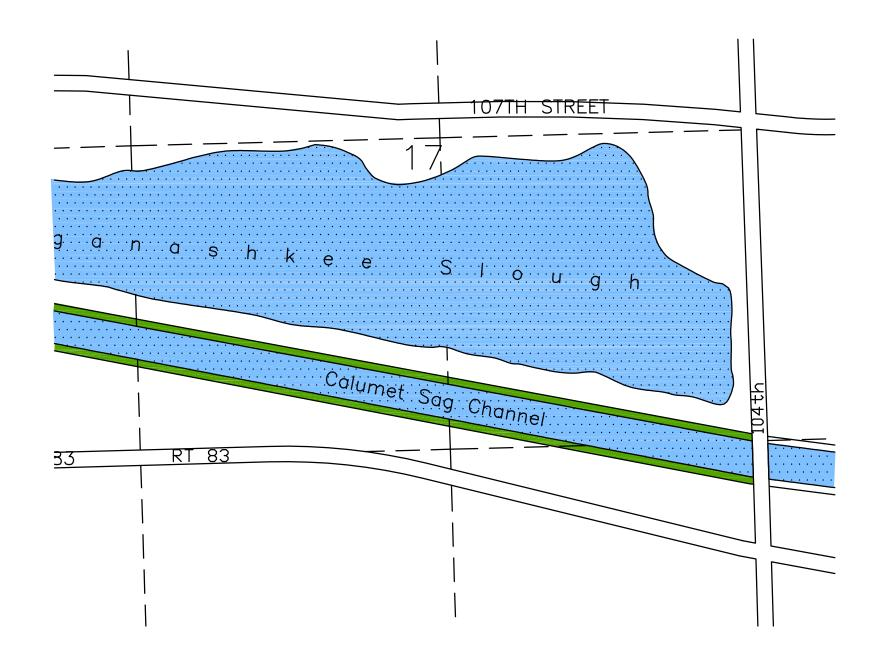







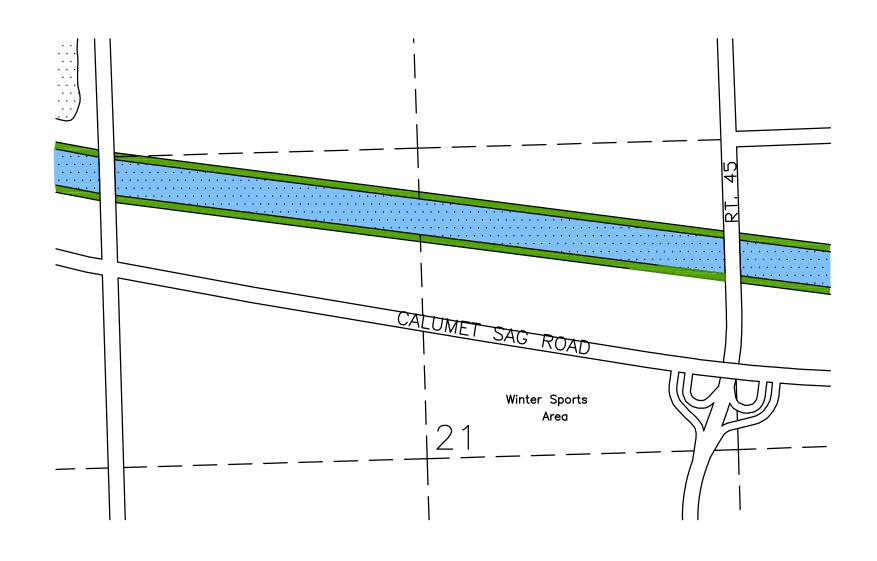







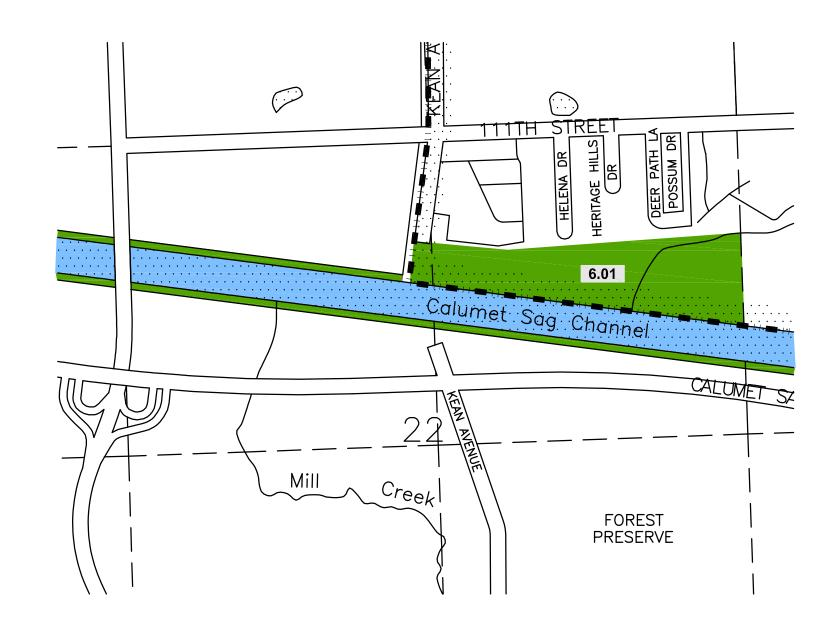









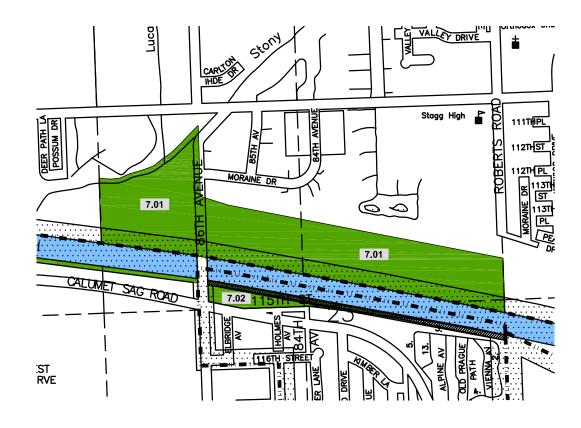





Index	Permittee or	Lease/	Acres		River Edge Renaissence
No.	Lessee	Perm.#	Leased	Terms of Lease	Parcel Number
6.01	City of Palos Hills	NL-290	175.25*	05-16-02 to 05-15-2041	18
	*Includes Index No.	7.01 & 8.09			



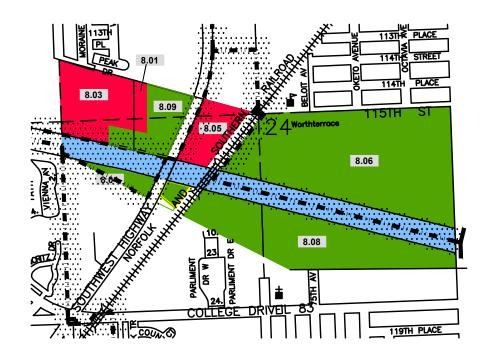




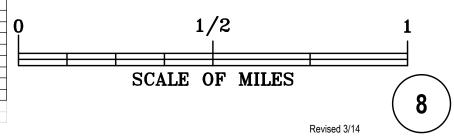
Index	Permittee or	Lease/	Acres		River Edge Renaissence
No.	Lessee	Perm.#	Leased	Terms of Lease	Parcel Number
7.01	City of Palos Hills	NL-290	172.25*	05-16-02 to 05-15-2041	18
7.02	Village of Palos Park	NL-304	23.20	03-01-10 to 02-28-2049	
	*Includes Index No 6.01	& 8.09			



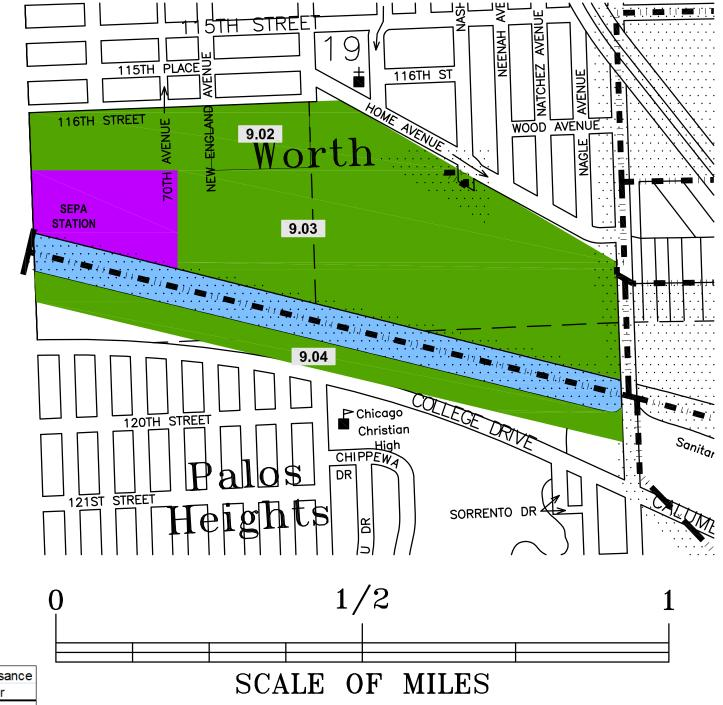




Index	Permittee or	Lease/	Acres		River Edge Renaissence
No.	Lessee	Perm.#	Leased	Terms of Lease	Parcel Number
8.01	City of Palos Hills	NL-290	4.65	05-16-02 to 05-15-2041	E#386 CWE 8.93 acres Parcel 8.01, 8.09 &8.04
8.02	Deleted	-	-	-	-
8.03	Consol. School Dist. 230	NL-253	17.00	01-01-03 to 01-31-2042	18
8.04	City of Palos Heights	NL#271	5.60	07-15-04 to 12-30-2038	1 9
8.05	Metra	NL-240	9.97	01-12-00 to 11-30-2040	
8.06	Village of Worth	NL-224	214.10	06-01-96 to 05-31-2035	14
8.07	Deleted	-		-	17
8.08	City of Palos Heights	NL-190	45.02	01-01-88 to12-30-2038	15
8.09	City of Palos Hills	L-290	172.25*	05-16-02 to 05-15-2041	
	Includes Parcels 6.01 & 7	.01			



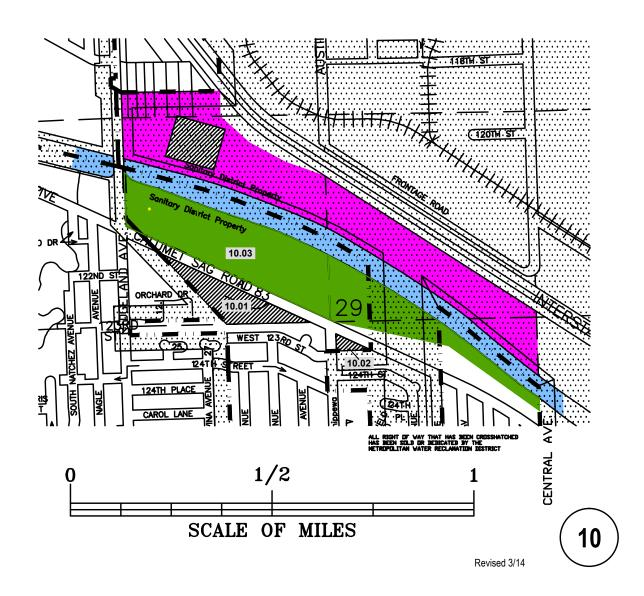




Index	Permittee or	Lease/	Acres		River Edge Renaissance
No.	Lessee	Perm.#	Leased	Terms of Lease	Parcel Number
9.02	Worth-Palos Park District	NL-188	10.69	02-12-82 to 02-11-2032	-
9.03	Village of Worth	NL-224	214.10	06-01-96 to 05-31-2058	12
9.04	City of Palos Heights	NL-190	33.92	01-01-88 to 12-30-2038	13

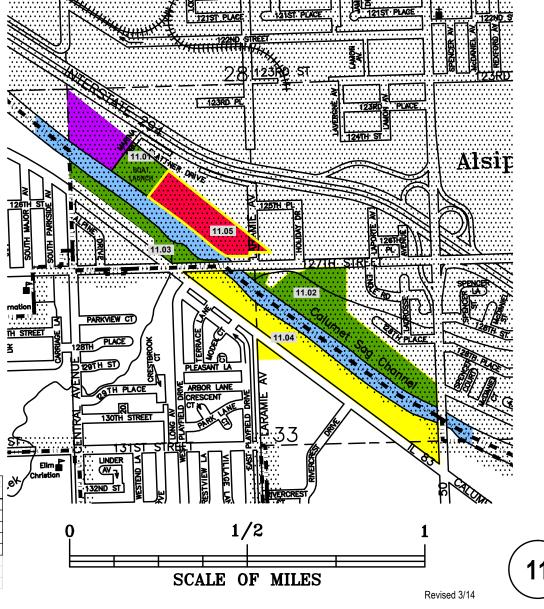


Index	Permittee or	Lease/	Acres		River Edge Renaissance
No.	Lessee	Perm.#	Leased	Tems of Lease	Parcel Number
10.01	Sold	-	12.25	-	-
10.02	Sold	-	1.86	-	-
10.03	Trinity College	NL-292	65.57	07-15-08 to 06-30-2058	Part of 10
10.04	Deleted				-
10.05	Deleted	-		-	Part of 10
10.06	Deleted	-			Part of 10
	P#485 to Christy W	eber Landso	apes. 12 a	cres on Corporate Parcel	from 10-17-11 to 12-3102013





Index	Permittee or	Lease/	Acres		River Edge Renaissance
No.	Lessee	Perm.#	Leased	Terms of Lease	Parcel Number
11.01	Village of Alsip	NL-004	6.71	02-24-83 to 02-23-2013	Part of 9
11.02	Alsip Park District	NL-212	34.49	11-01-93 to 10-31-2052	7
11.03	Alsip Park District	NL-212	12.76	11-01-93 to 10-31-2052	Part of 10
11.04	Vacant		18.73		8
11.05	Ozinga Bros., Inc.	NL#275	10.18	01-01-06 to 12-31-2044	Part of 9
	*Includes Index No. 10.03				





NOTE: ALL RIGHT OF WAY THAT HAS BEEN CROSSHATCHED HAS BEEN SOLD OR DEDICATED BY THE METROPOLITAN WATER RECLAMATION DISTRICT

Lease/

Perm.#

NL-212

NL-212

NL-286

P#323

NL-212

Acres

Leased

22.65

2.38

6.75

41.22

4.38

0.99

1.16

Terms of Lease

11-01-93 to 10-31-2052

11-01-93 to 10-31-2052

01-18-07 to 01-17-2046

11-01-03 to 04-30-2014

Index

No.

12.01

12.02

12.03

12.04

12.05

12.06

12.07

12.08

12.09

12.11

Permittee or

Lessee

Alsip Park District

Alsip Park District

Prestone Products

Illinois Mining Corp.

Alsip Park District

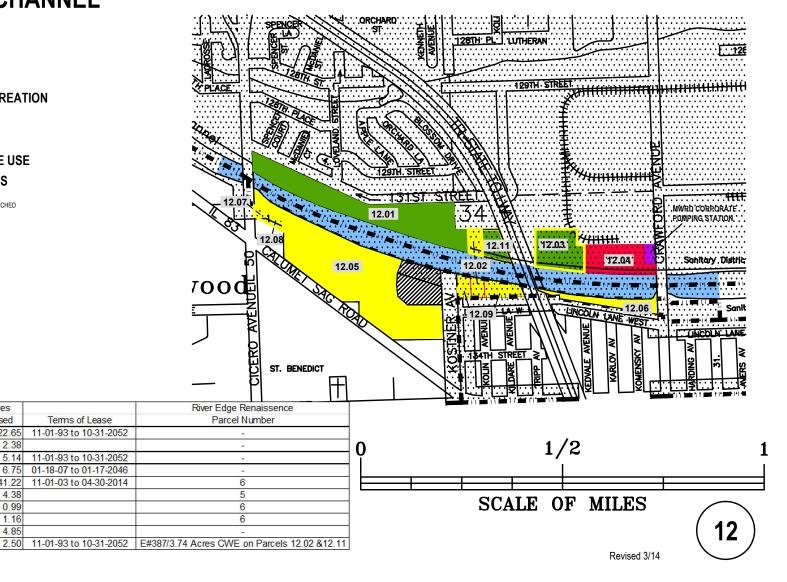
Vacant

Vacant

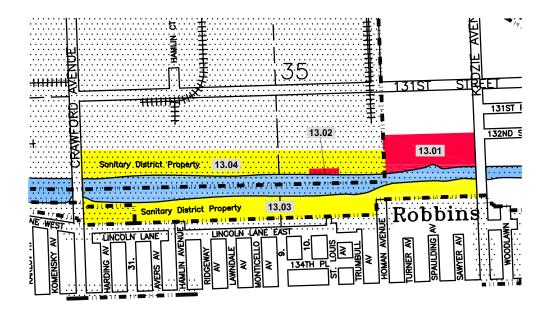
Vacant


Vacant

Vacant



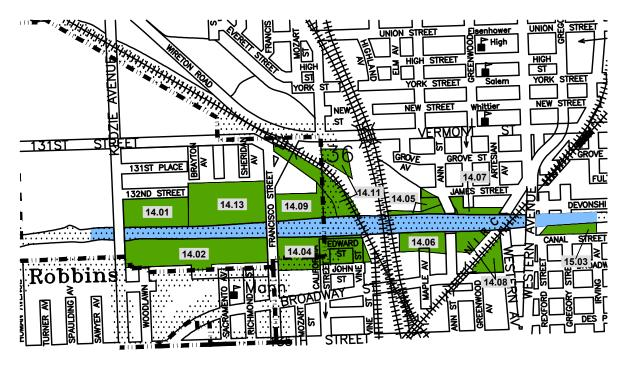







	Index	Permittee or	Lease/	Acres		River Edge Renaissence
-[No.	Lessee	Perm.#	Leased	Terms of Lease	Parcel Number
	13.01	Premcor Refining Group	NL-289	18.50	05-03-07 to 05-02-2046	Easement 382 to West Shore Pipeline Co. Exp. 03-14-2027
	13.02	NuStar	NL306	0.50	04-20-12 to 04-19-2032	-
[13.03	Vacant	-	30.20		4
	13.04	Vacant	-	29.50	-	-

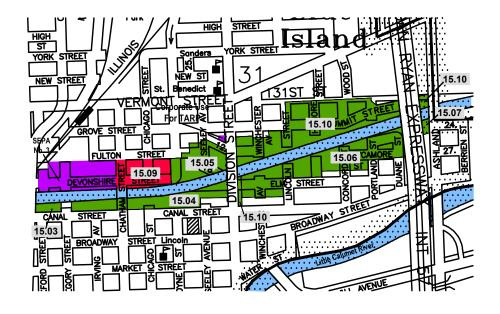





Index	Permittee or	Lease/	Acres		River Edge Renaissence
No.	Lessee	Perm.#	Leased	Terms of Lease	Parcel Number
14.01	City of Blue Island	NL-314	6.65	06-01-13 to 05-31-2052	-
14.02	City of Blue Island	NL-314	12.61	06-01-13 to 05-31-2052	2
14.03	Deleted	16	-	-	3
14.04	City of Blue Island	NL-314	4.47	06-01-13 to 05-31-2052	-
14.05	City of Blue Island	NL-314	1.88	06-01-13 to 05-31-2052	
14.06	City of Blue Island	NL-314	3.90	06-01-13 to 05-31-2052	Part of 1A
14.07	City of Blue Island	NL-314	1.74	06-01-13 to 05-31-2052	
14.08	City of Blue Island	NL-314	4.72	06-01-13 to 05-31-2052	Part of 1A
14.09	City of Blue Island	NL-314	3.44	06-01-13 to 05-31-2052	Part of 1A
14.10	Deleted	i i i	0.96		-
14.11	City of Blue Island	NL-314	9.5	06-01-13 to 05-31-2052	E.
14.12	Deleted				
14.13	City of Blue Island	NL-314	10.74	06-01-13 to 05-31-2052	



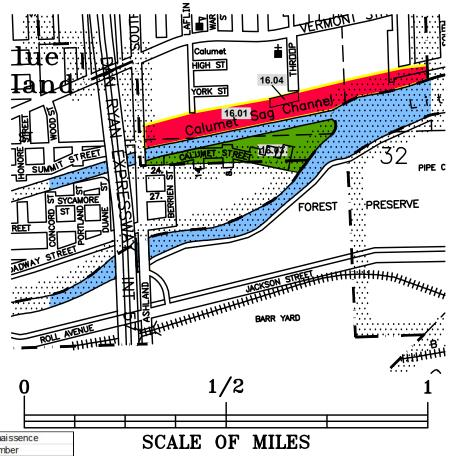




Index	Permittee or	Lease/	Acres		River Edge Renaissence
No.	Lessee	Perm.#	Leased	Terms of Lease	Parcel Number
15.01	Deleted	:=	-	-	÷ ·
15.02	Deleted	1	-	-	-
15.03	City of Blue Island	NL-314	3.10	06-01-13 to 05-31-2052	Part of 1A
15.04	City of Blue Island	NL-314	8.12	06-01-13 to 05-31-2052	Part of 1A
15.05	City of Blue Island	NL-314	3.21	06-01-13 to 05-31-2052	Part of 1A
15.06	City of Blue Island	NL-314	15.89	06-01-13 to 05-31-2052	Part of 1A
15.07	City of Blue Island	NL-314	0.94	06-01-13 to 05-31-2052	Part of 1A
15.08	Deleted	-		-	Part of 1A
15.09	City of Blue Island	NL-204	3.65	10-15-90 to 10-14 2015	-
15.10	City of Blue Island	NL-314	18.33	06-01-13 to 05-31-2052	=







Index	Permittee or	Lease/	Acres		River Edge Renaissence
No.	Lessee	Perm.#	Leased	Terms of Lease	Parcel Number
16.01	Ozinga Ready Mix	NL-309	24.32	09-15-12 to 09-14-2051	
16.02	Deleted	-		-	
16.03	City of Blue Island	NL-314	11.65	06-01-13 to 05-31-2052	FI.
16.04	Ferguson Ent., Inc.	Permit 300	1.18	09-01-11 to 08-31-2016	H
16.05	Deleted	1		2	